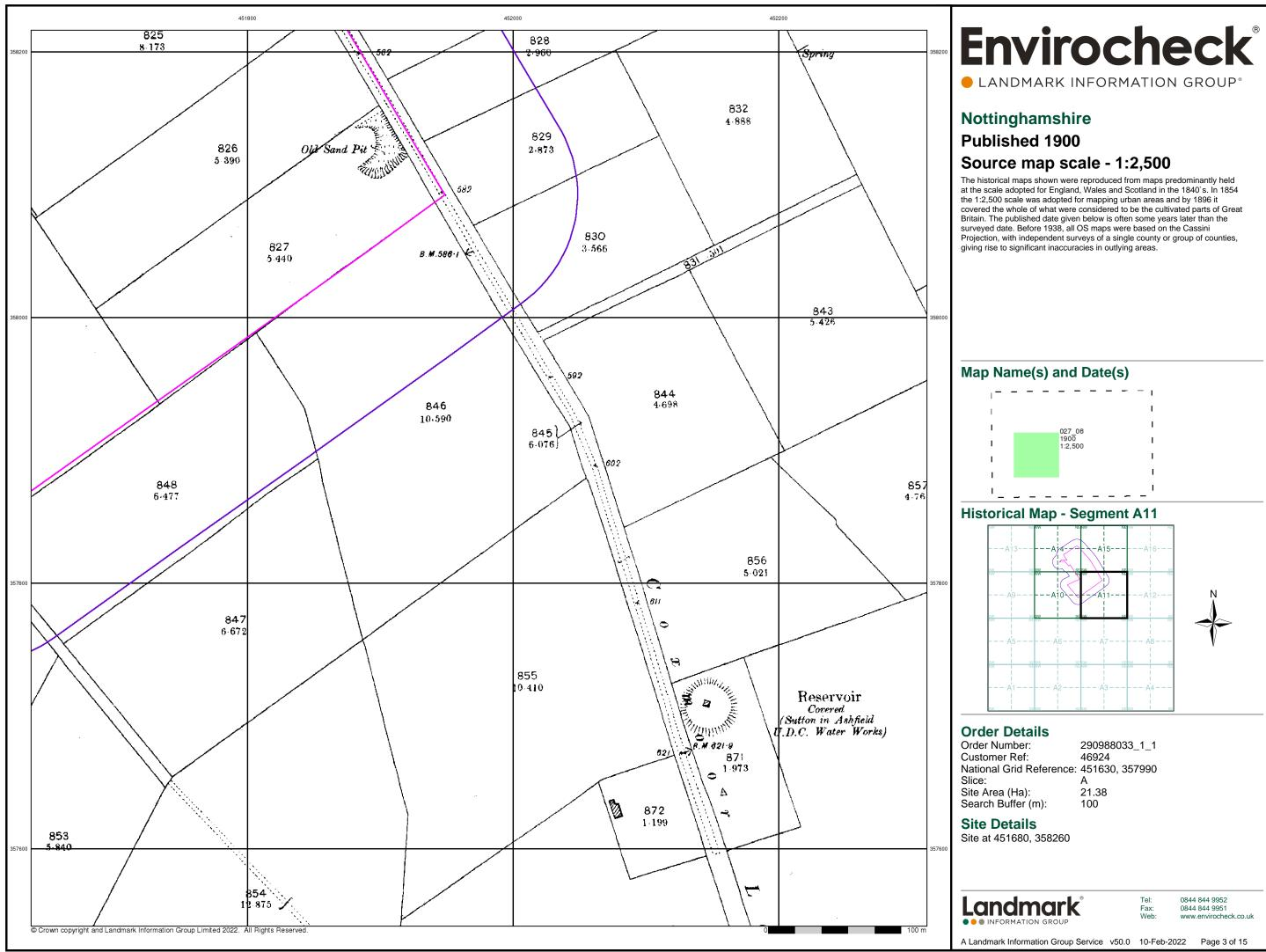


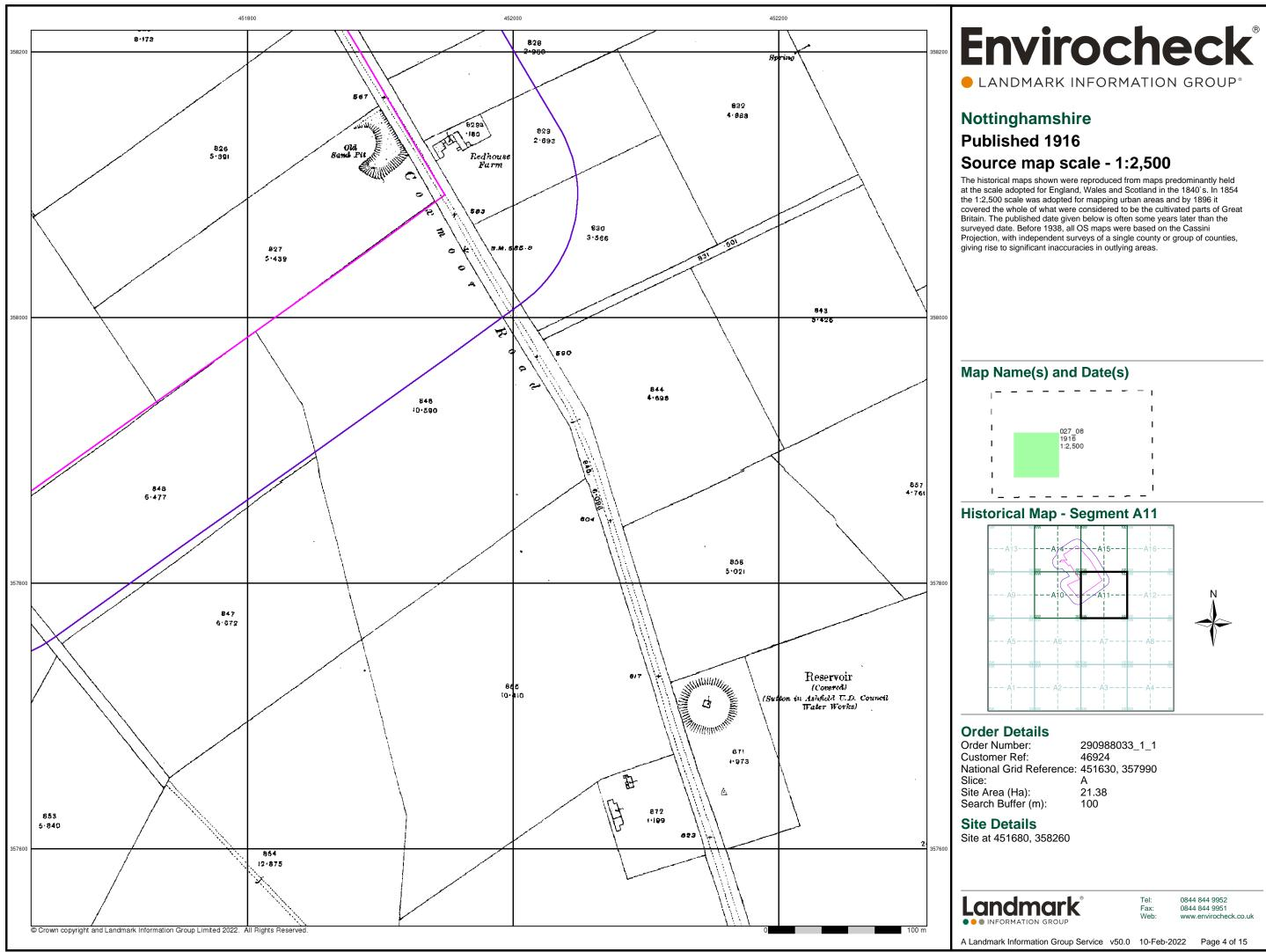
DISCLAIMER

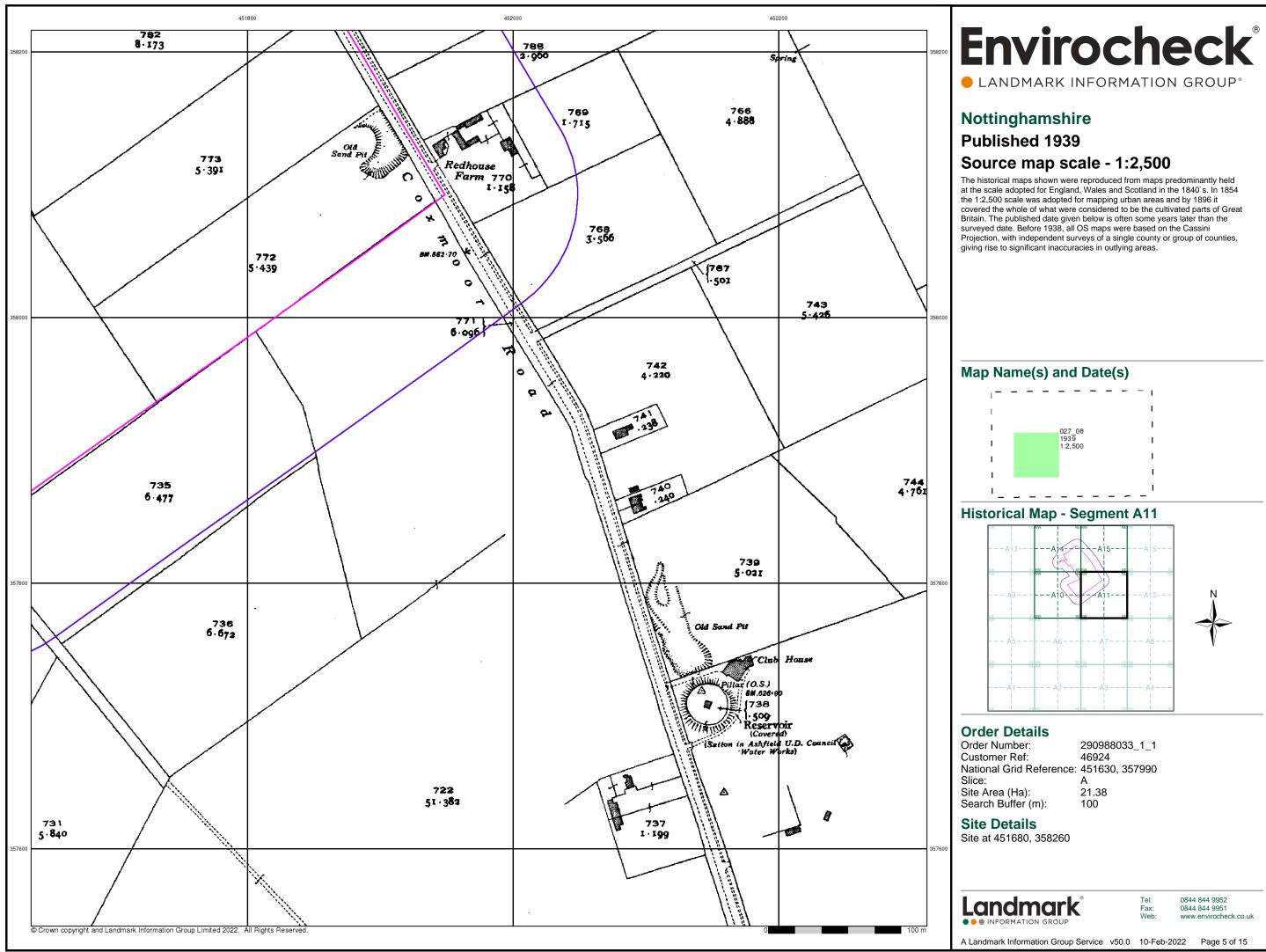
This document or some parts of it may not be accessible when using adaptive technology.

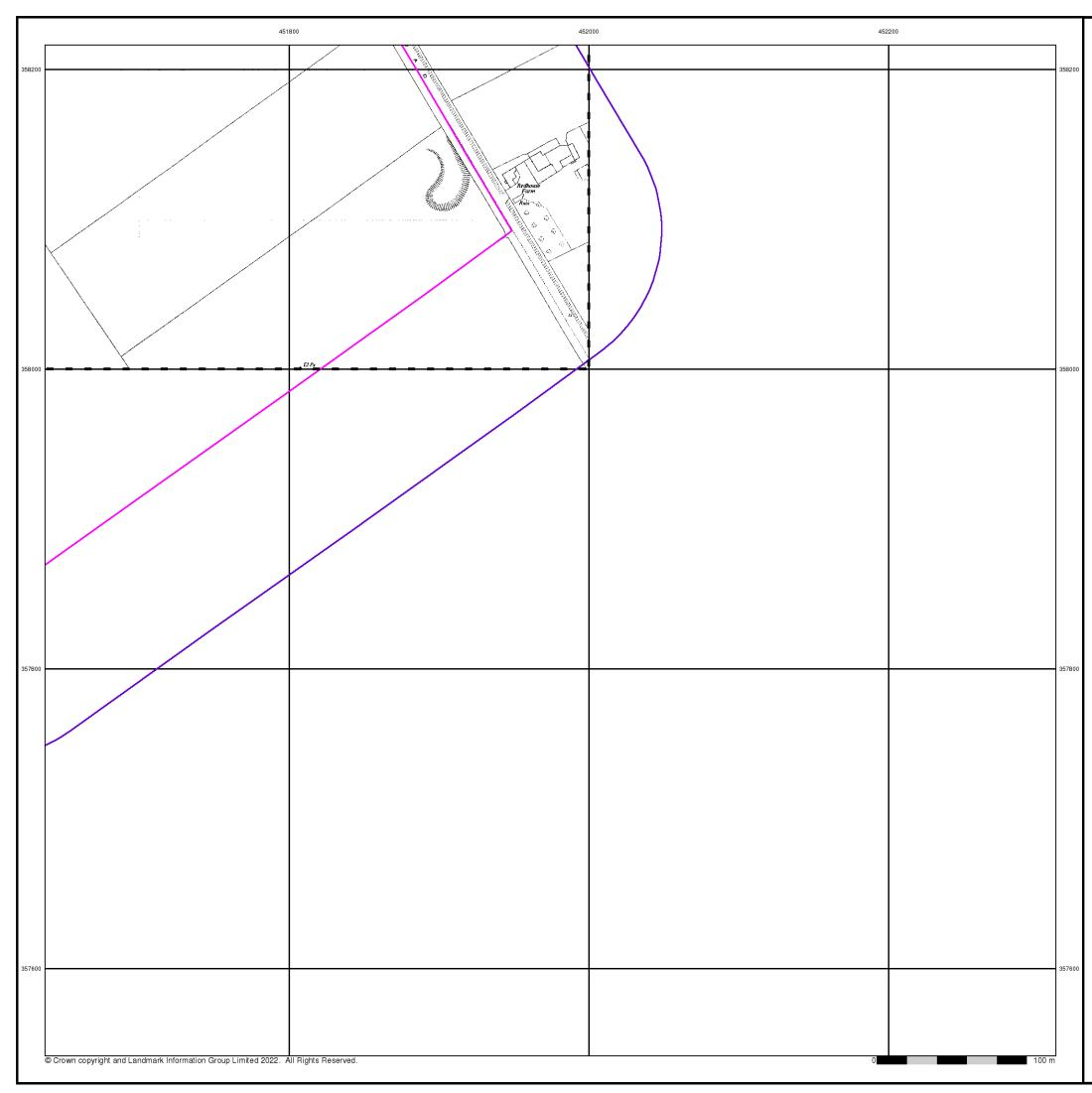
If you require assistance with accessing the content of the document, please contact us and quote the document name and the web page you found it on:

• email: Planning – <u>planning.admin@ashfield.gov.uk</u>










Ordnance Survey Plan

Published 1958

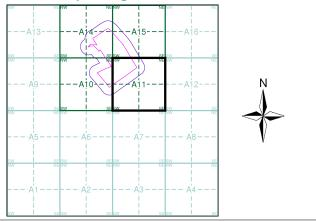
Source map scale - 1:1,250

The historical maps shown were reproduced from maps predominantly held at the scale adopted for England, Wales and Scotland in the 1840's. In 1854 the 1:2,500 scale was adopted for mapping urban areas and by 1896 it covered the whole of what were considered to be the cultivated parts of Great Britain. The published date given below is often some years later than the surveyed date. Before 1938, all OS maps were based on the Cassini Projection, with independent surveys of a single county or group of counties, giving rise to significant inaccuracies in outlying areas.

Map Name(s) and Date(s)



Historical Map - Segment A11



Order Details

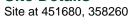
Order Number: Customer Ref: National Grid Reference: 451630, 357990 Slice: Site Area (Ha): Search Buffer (m):

290988033_1_1 46924 А 21.38 100

> Tel: Fax:

> Web:

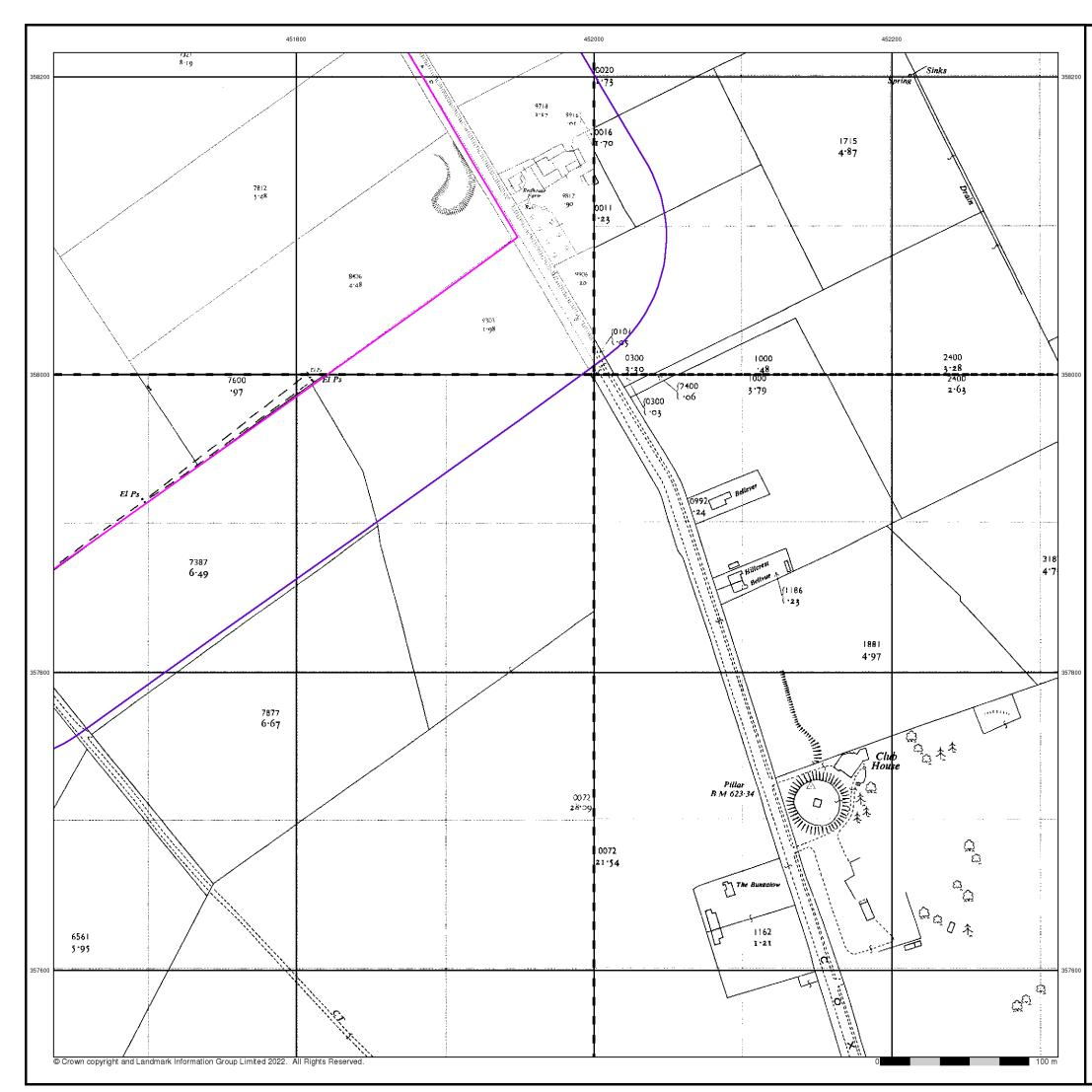






0844 844 9952 0844 844 9951 www.envirocheck.co.uk

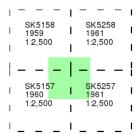
A Landmark Information Group Service v50.0 10-Feb-2022 Page 6 of 15



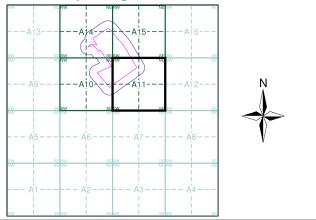
Ordnance Survey Plan Published 1959 - 1961 Source map scale - 1:2,500

The historical maps shown were reproduced from maps predominantly held at the scale adopted for England, Wales and Scotland in the 1840's. In 1854 the 1:2,500 scale was adopted for mapping urban areas and by 1896 it covered the whole of what were considered to be the cultivated parts of Great Britain. The published date given below is often some years later than the surveyed date. Before 1938, all OS maps were based on the Cassini Projection, with independent surveys of a single county or group of counties, giving rise to significant inaccuracies in outlying areas.

Map Name(s) and Date(s)



Historical Map - Segment A11



Order Details

Order Number: Customer Ref: National Grid Reference: 451630, 357990 Slice: А Site Area (Ha): Search Buffer (m): 100

290988033_1_1 46924 21.38

> Tel: Fax:

Web:



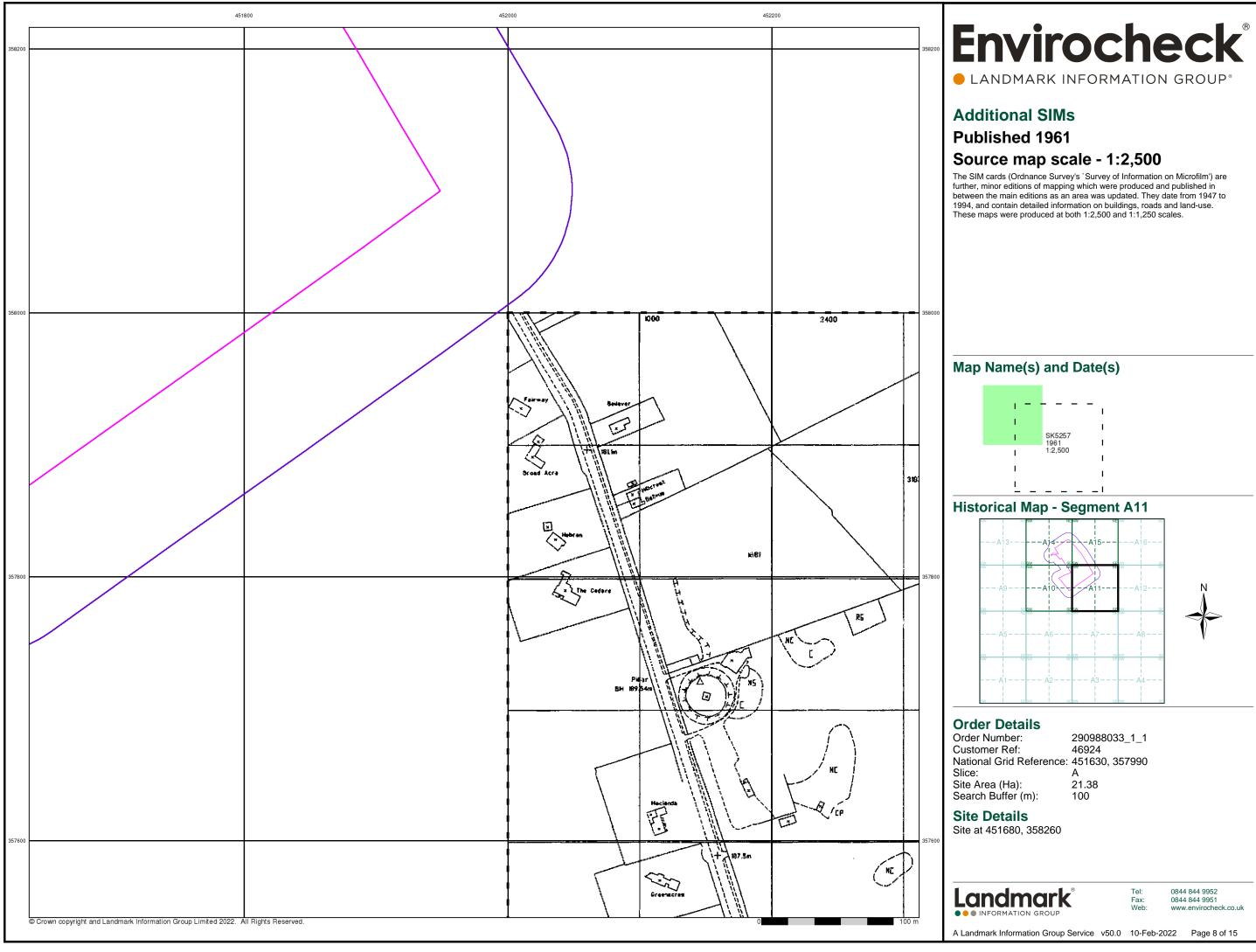
Site at 451680, 358260




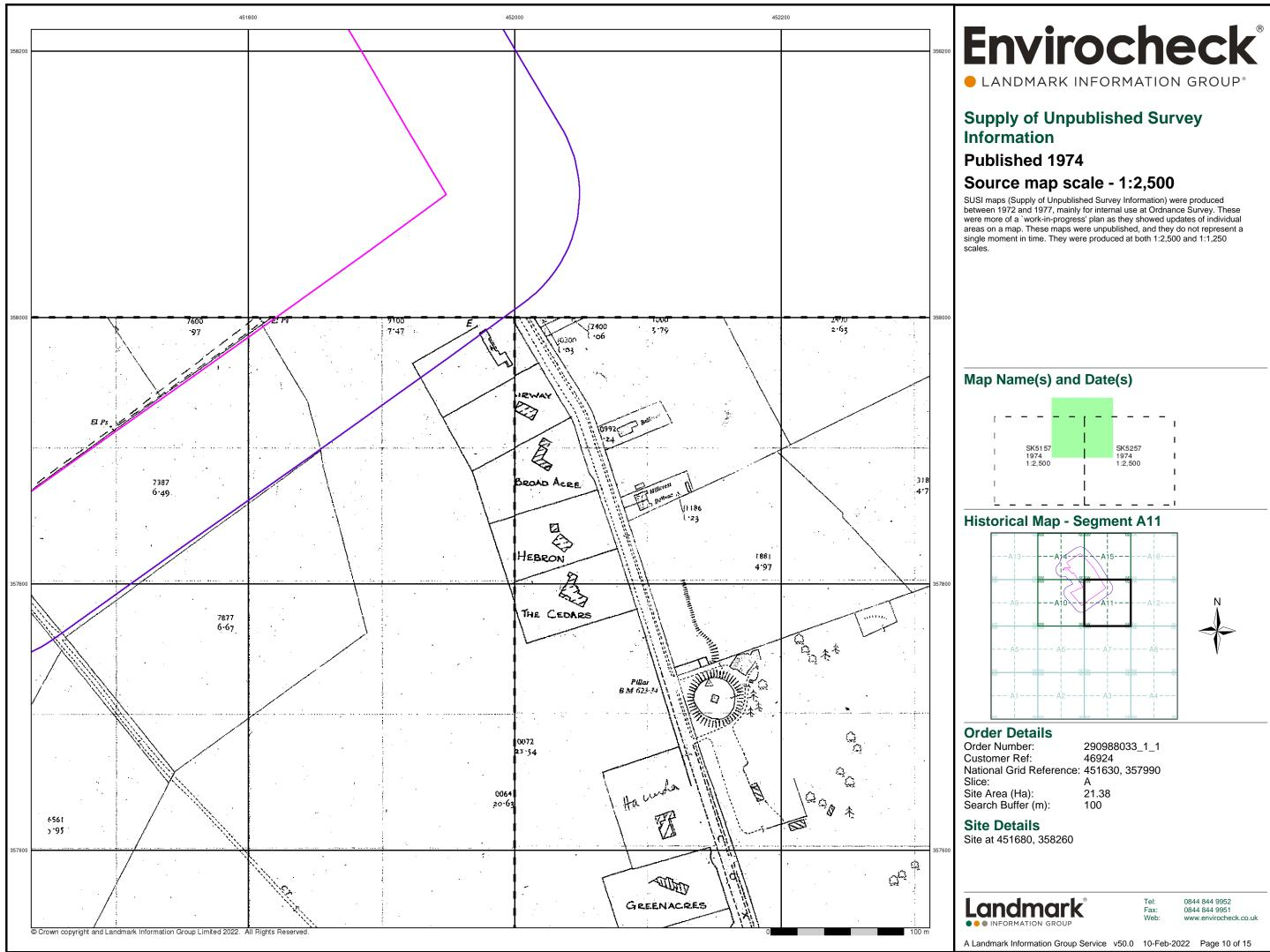
0844 844 9952 0844 844 9951

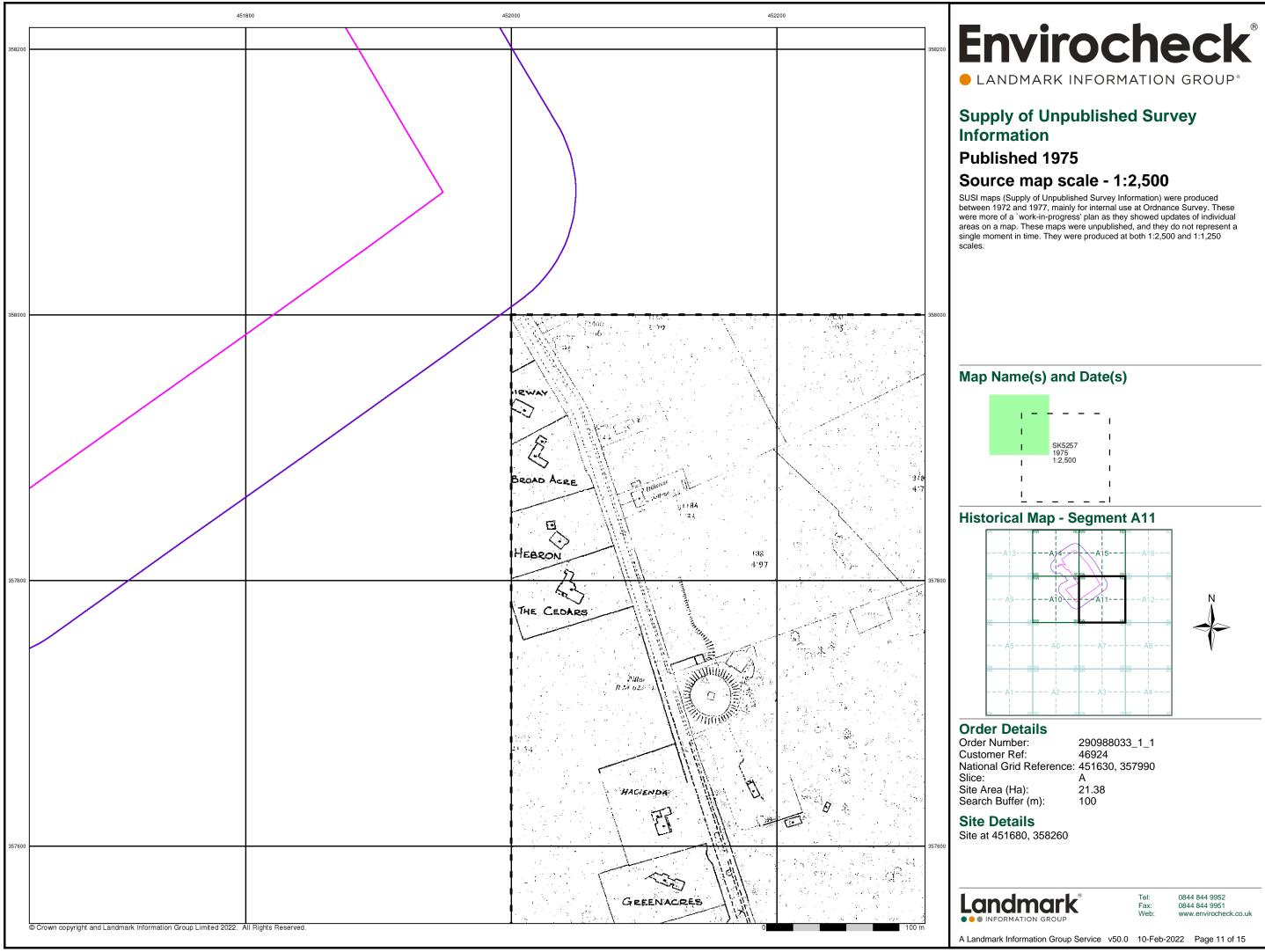
www.envirocheck.co.uk

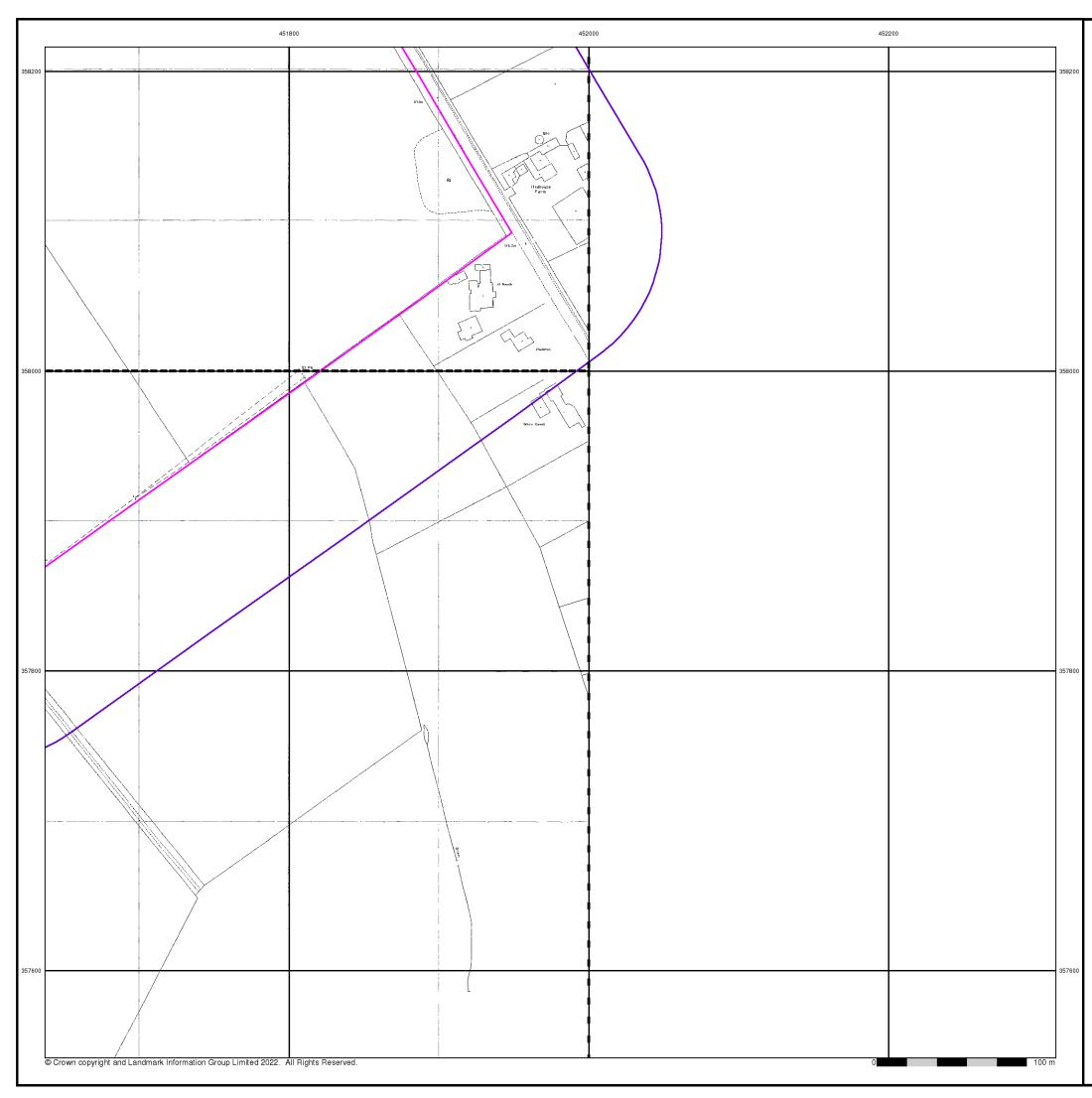
A Landmark Information Group Service v50.0 10-Feb-2022 Page 7 of 15












Large-Scale National Grid Data Published 1994

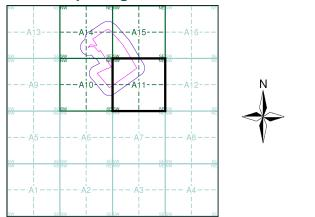
Source map scale - 1:1,250

'Large Scale National Grid Data' superseded SIM cards (Ordnance Survey's 'Survey of Information on Microfilm') in 1992, and continued to be produced until 1999. These maps were the fore-runners of digital mapping and so provide detailed information on houses and roads, but tend to show less topographic features such as vegetation. These maps were produced at both 1:2,500 and 1:1,250 scales.

Map Name(s) and Date(s)



Historical Map - Segment A11

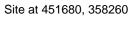


Order Details

Order Number: Customer Ref: National Grid Reference: 451630, 357990 Slice: Site Area (Ha): Search Buffer (m):

290988033_1_1 46924 А 21.38 100



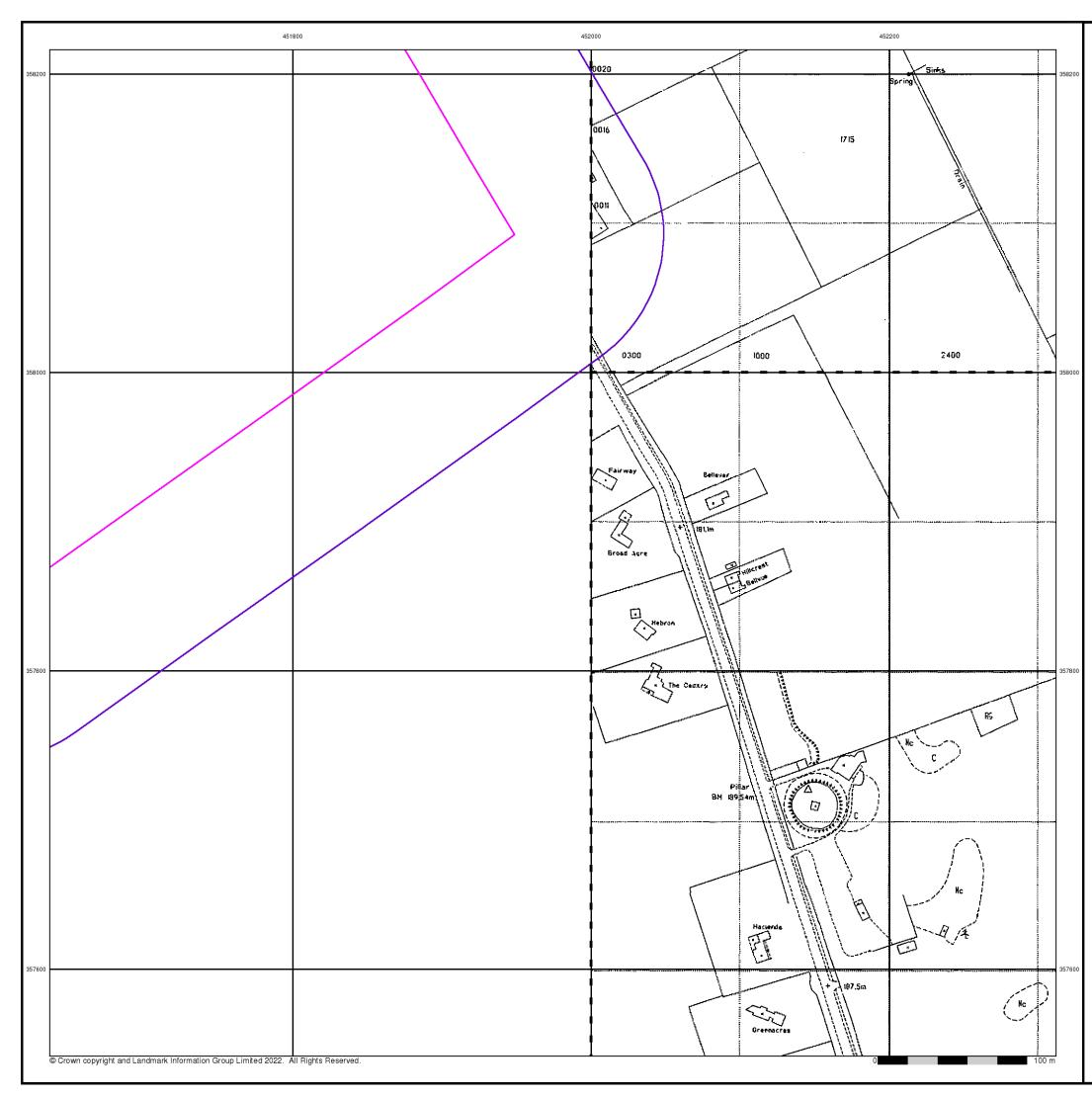




0844 844 9952 0844 844 9951 www.envirocheck.co.uk

Web: A Landmark Information Group Service v50.0 10-Feb-2022 Page 12 of 15

Tel: Fax:

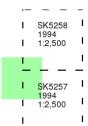


Large-Scale National Grid Data Published 1994

Source map scale - 1:2,500

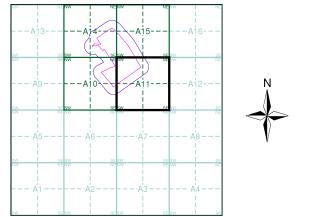
'Large Scale National Grid Data' superseded SIM cards (Ordnance Survey's 'Survey of Information on Microfilm') in 1992, and continued to be produced until 1999. These maps were the fore-runners of digital mapping and so provide detailed information on houses and roads, but tend to show less topographic features such as vegetation. These maps were produced at both 1:2,500 and 1:1,250 scales.

Map Name(s) and Date(s)



_ _

Historical Map - Segment A11



Order Details

Order Number: Customer Ref: National Grid Reference: 451630, 357990 Slice: Site Area (Ha): Search Buffer (m):

290988033_1_1 46924 А 21.38 100



Site at 451680, 358260



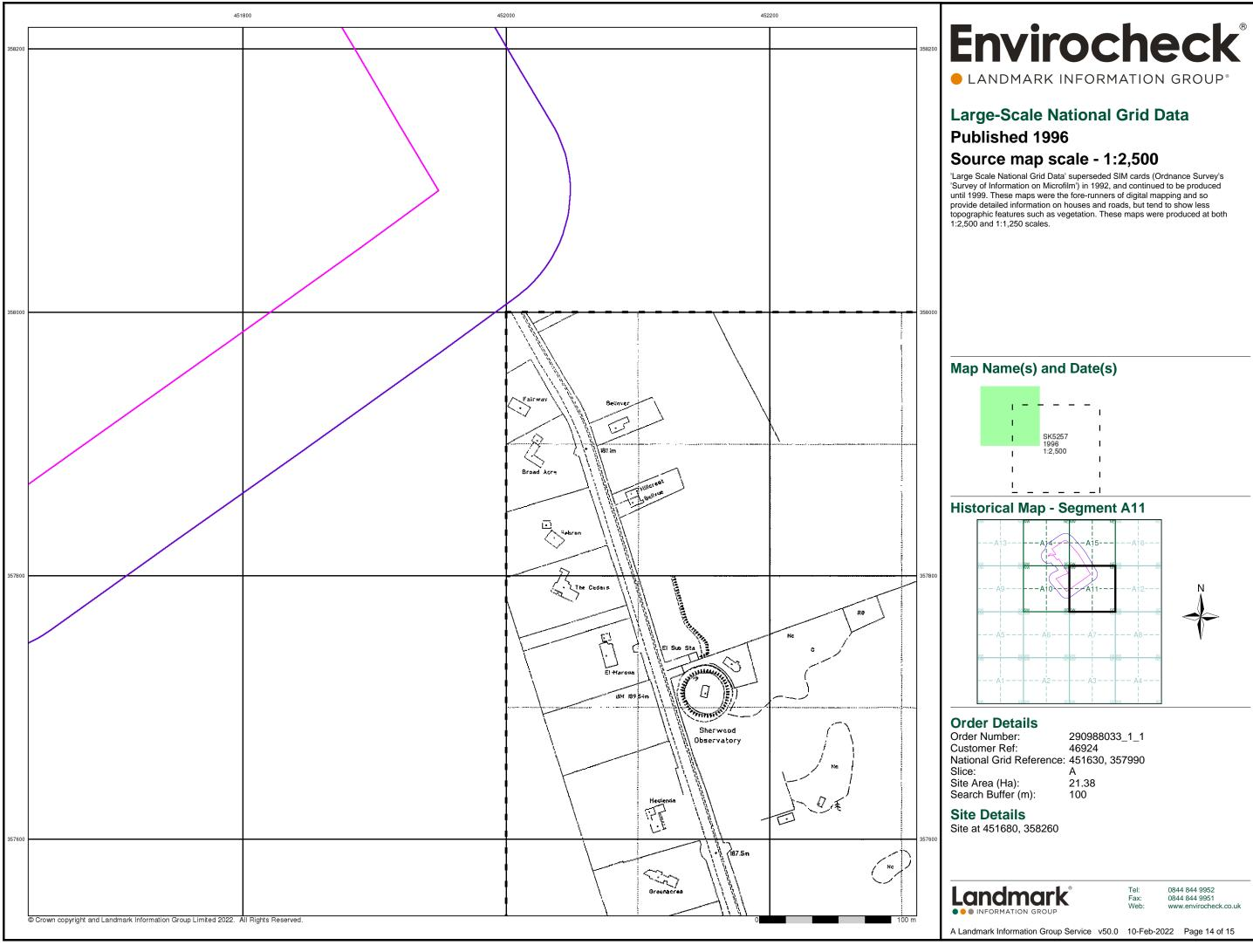
0844 844 9952

Tel:

Fax:

Web:

0844 844 9951 www.envirocheck.co.uk



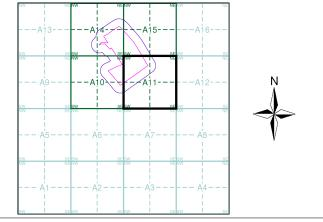


Historical Aerial Photography

Published 1999

This aerial photography was produced by Getmapping, these vertical aerial photographs provide a seamless, full colour survey of the whole of Great Britain

Historical Aerial Photography - Segment A11



Order Details

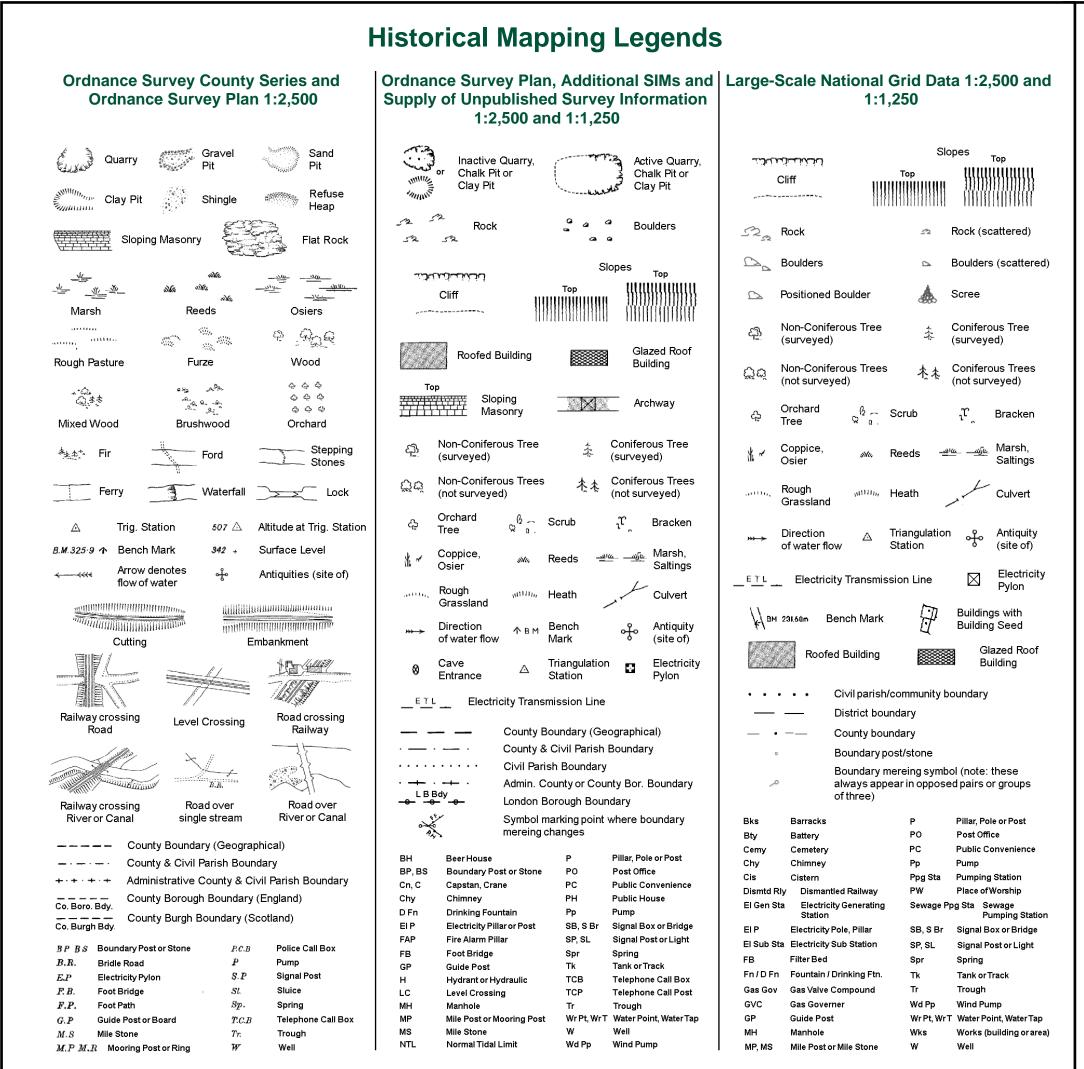
Order Number:290988033_1_1Customer Ref:46924National Grid Reference:451630, 357990Slice:ASite Area (Ha):21.38Search Buffer (m):100

Site Details Site at 451680, 358260



0844 844 9952 0844 844 9951 www.envirocheck.co.uk

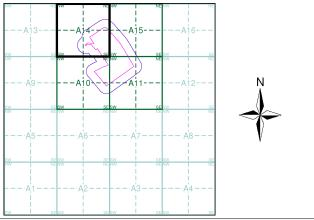
Tel: Fax: Web:



Historical Mapping & Photography included:

Mapping Type	Scale	Date	Pg
Nottinghamshire	1:2,500	1878 - 1880	2
Nottinghamshire	1:2,500	1899 - 1900	3
Nottinghamshire	1:2,500	1916 - 1918	4
Nottinghamshire	1:2,500	1938 - 1939	5
Ordnance Survey Plan	1:1,250	1958 - 1959	6
Ordnance Survey Plan	1:2,500	1959	7
Ordnance Survey Plan	1:1,250	1963 - 1978	8
Supply of Unpublished Survey Information	1:1,250	1974 - 1976	9
Additional SIMs	1:1,250	1983 - 1986	10
Additional SIMs	1:1,250	1985 - 1992	11
Large-Scale National Grid Data	1:1,250	1994	12
Large-Scale National Grid Data	1:1,250	1994	13
Large-Scale National Grid Data	1:1,250	1996	14
Historical Aerial Photography	1:2,500	1999	15

Historical Map - Segment A14



Order Details

Order Number: Customer Ref: National Grid Reference: 451630, 357990 Slice: Site Area (Ha): Search Buffer (m):

290988033_1_1 46924 Α 21.38 100

Tel

Fax:

Web:

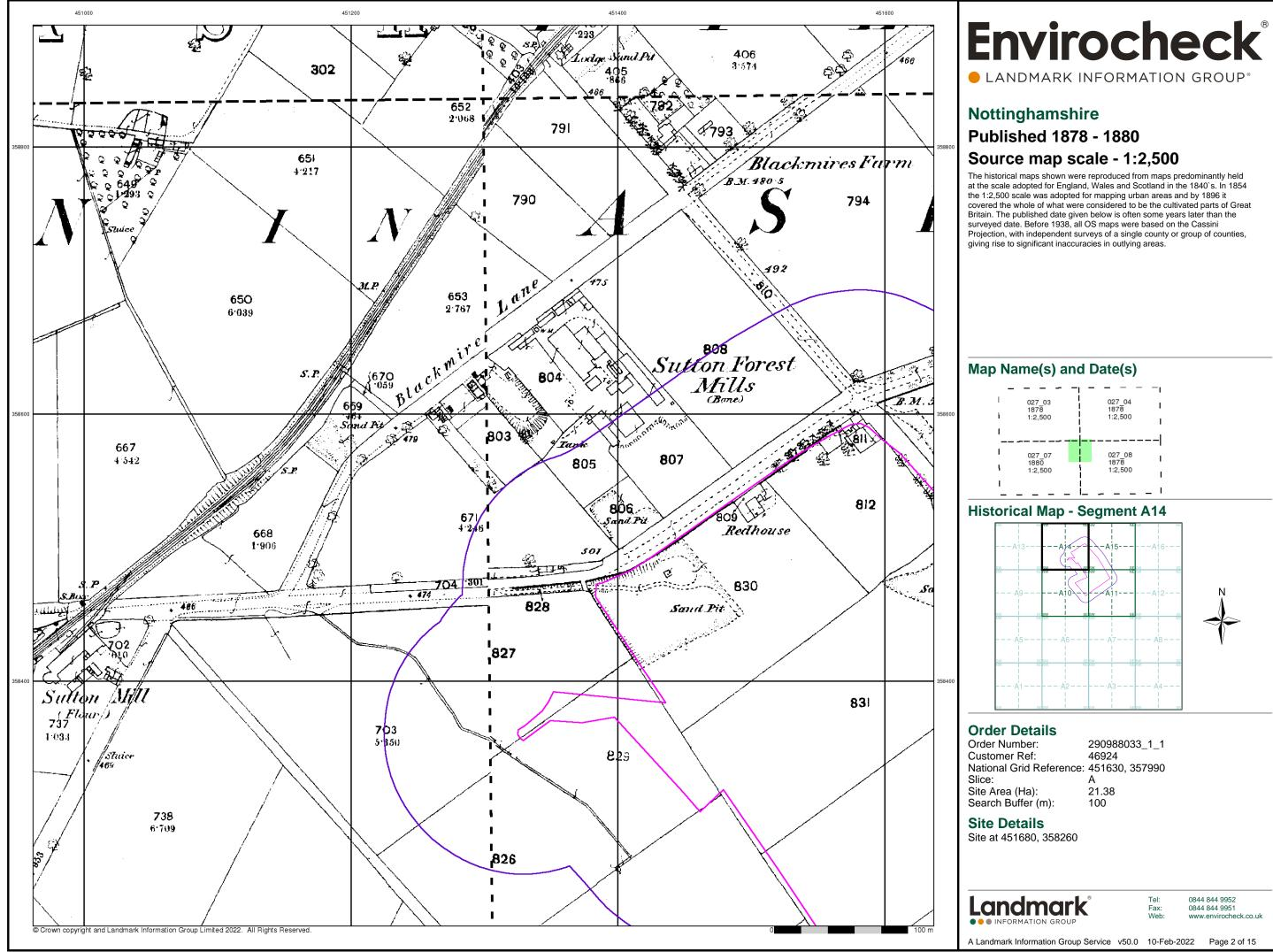


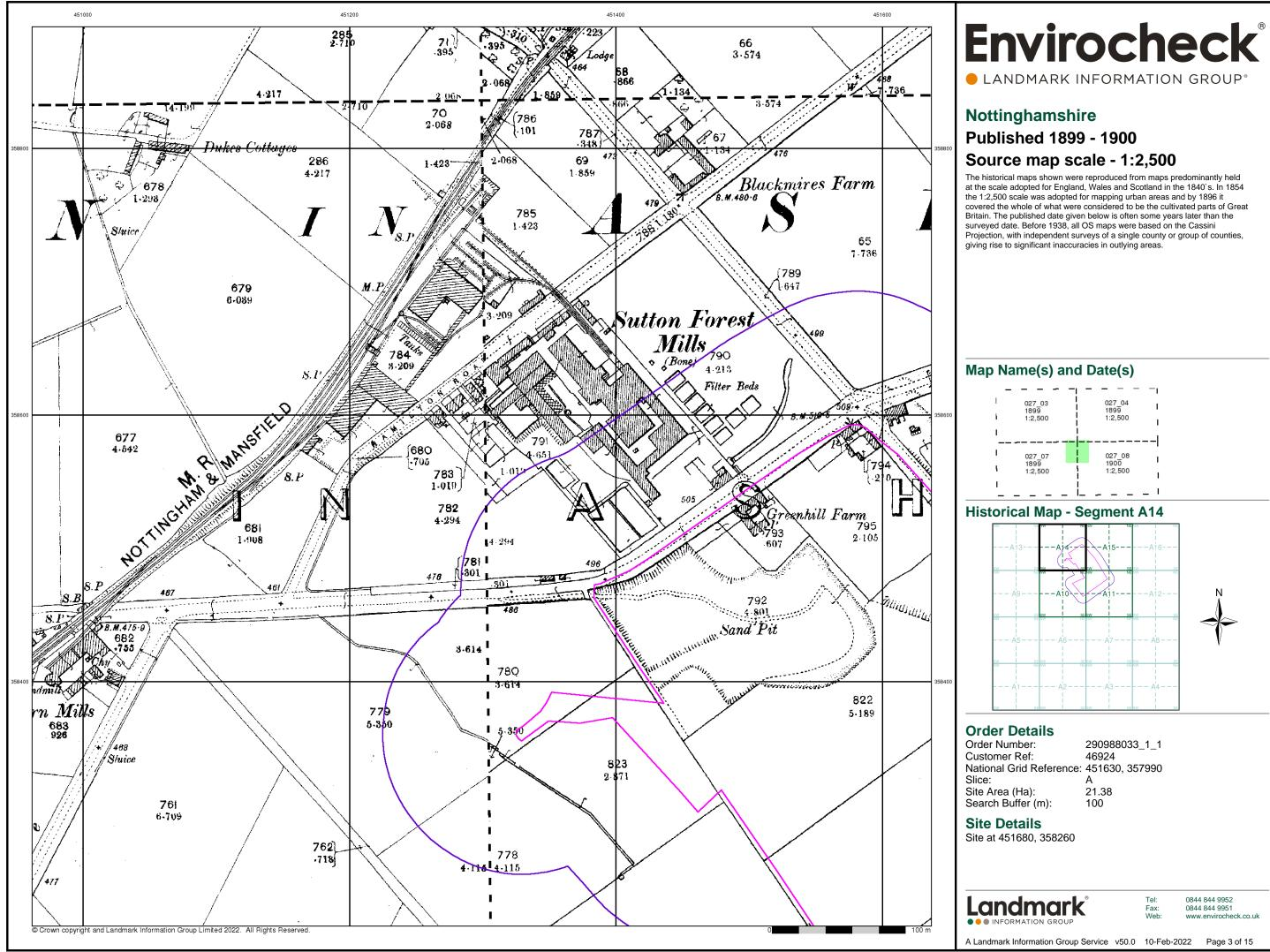
Site at 451680, 358260

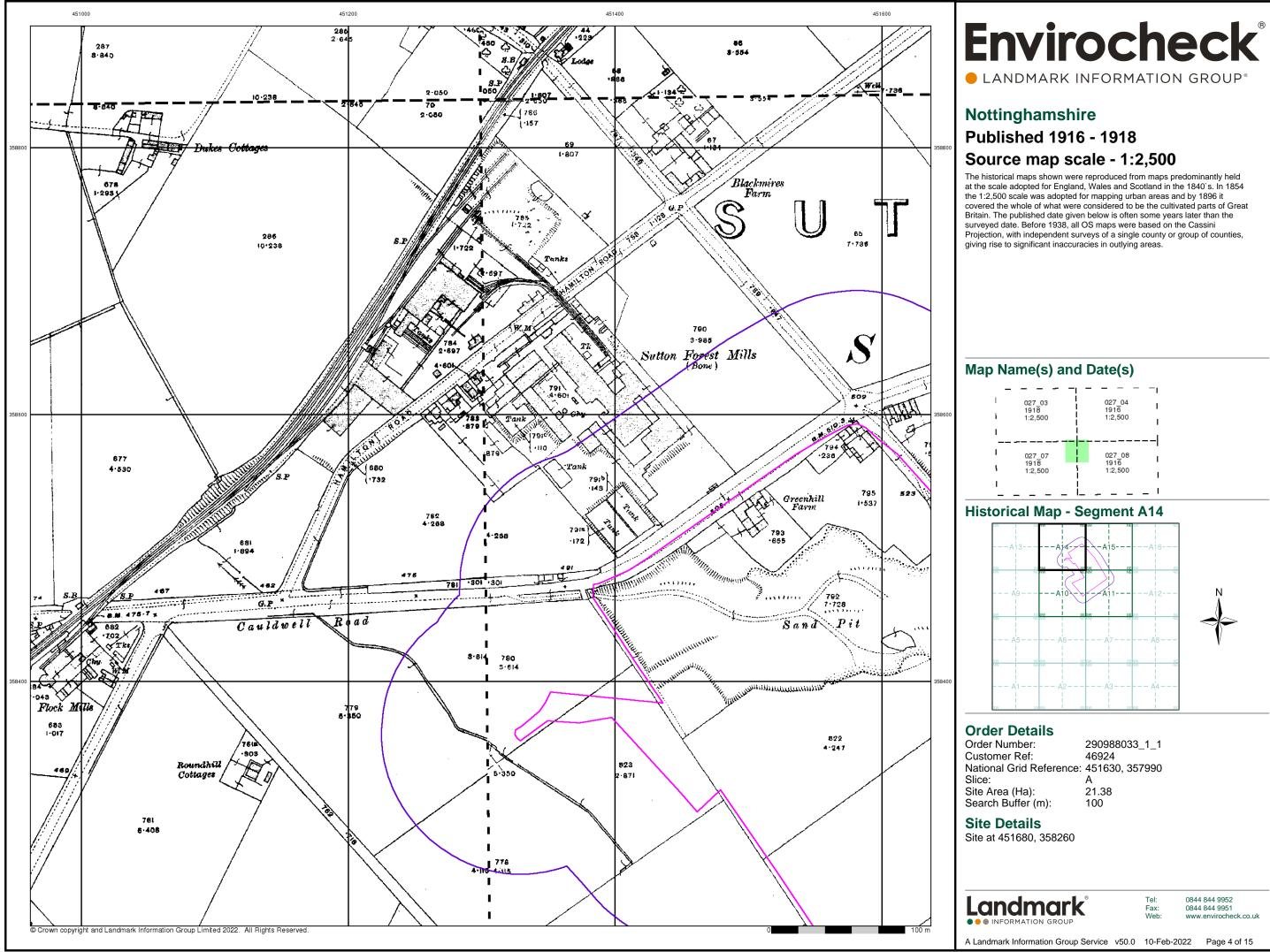


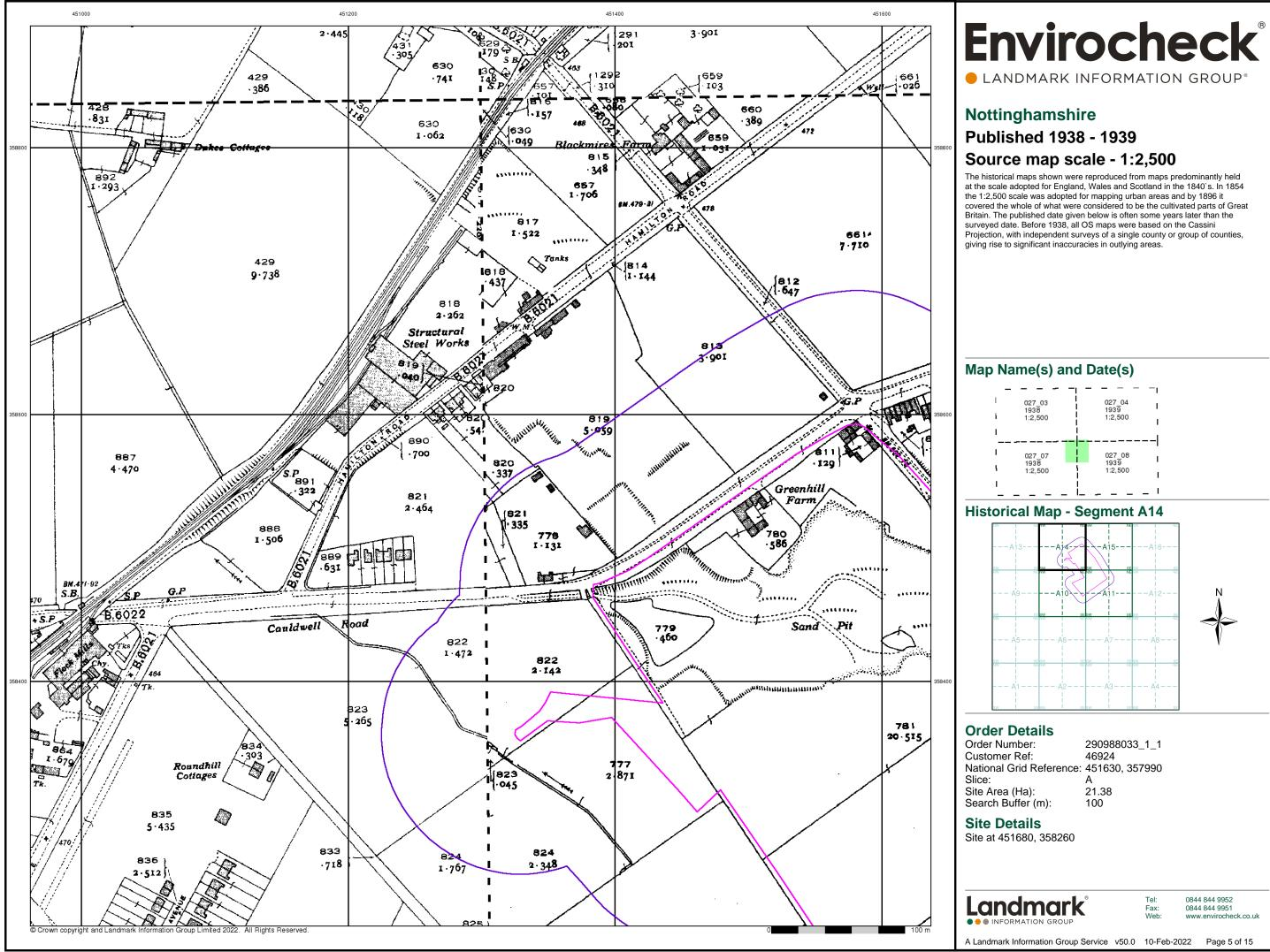
0844 844 9952 0844 844 9951 www.envirocheck.co.uk

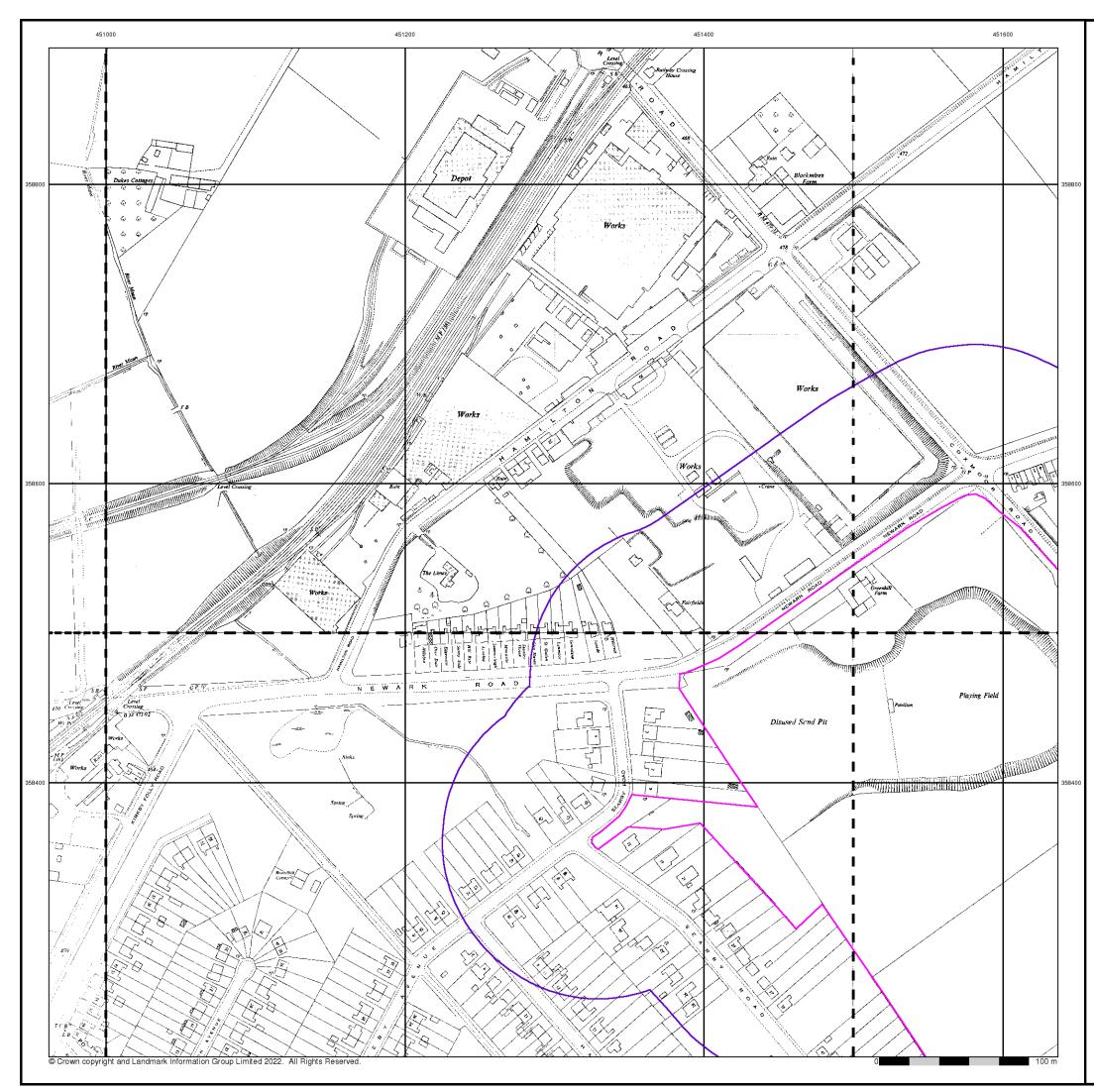
A Landmark Information Group Service v50.0 10-Feb-2022 Page 1 of 15











Ordnance Survey Plan Published 1958 - 1959 Source map scale - 1:1,250

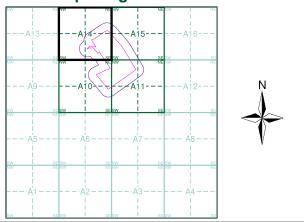
The historical maps shown were reproduced from maps predominantly held at the scale adopted for England, Wales and Scotland in the 1840's. In 1854 the 1:2,500 scale was adopted for mapping urban areas and by 1896 it covered the whole of what were considered to be the cultivated parts of Great Britain. The published date given below is often some years later than the surveyed date. Before 1938, all OS maps were based on the Cassini Projection, with independent surveys of a single county or group of counties, giving rise to significant inaccuracies in outlying areas.

Map Name(s) and Date(s)

 	– – – SK5058NE 1959 1:1,250	SK5158NW 1958 1:1,250	SK5158NE 1958 1:1,250
ł			
I	SK5058SE 1959	SK5158SW 1958	SK5158SE 1958
T	1:1,250	1:1,250	1:1,250

· _ _ _ I _ _ _ I _ _ _ I

Historical Map - Segment A14



Order Details

Order Number: Customer Ref: National Grid Reference: 451630, 357990 Slice: А Site Area (Ha): Search Buffer (m):

290988033_1_1 46924 21.38 100



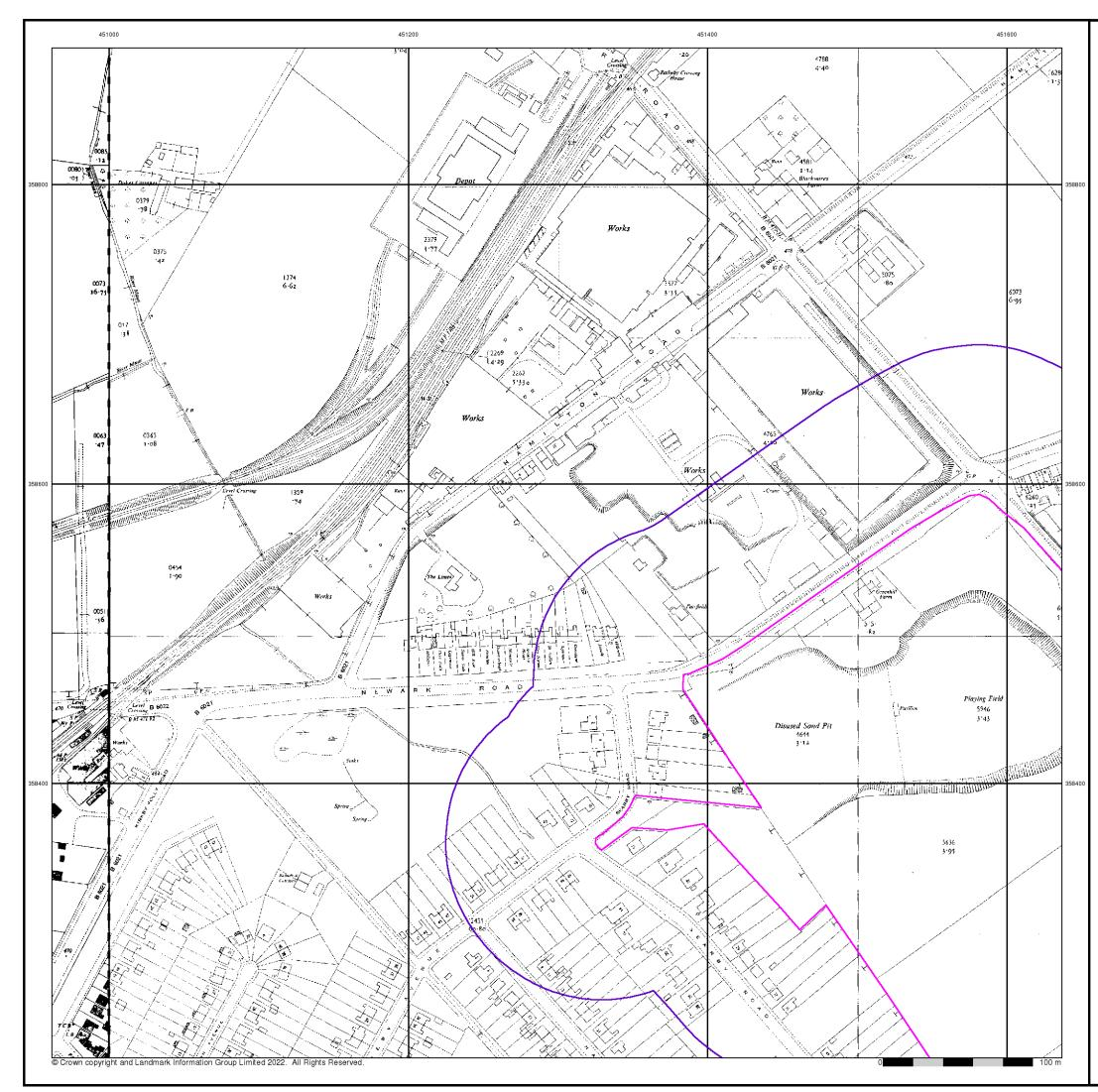




0844 844 9952 0844 844 9951 www.envirocheck.co.uk

Tel: Fax:

Web:



Ordnance Survey Plan

Published 1959

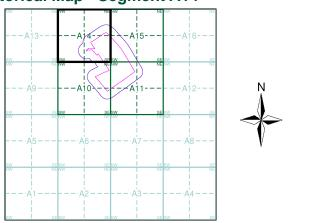
Source map scale - 1:2,500

The historical maps shown were reproduced from maps predominantly held at the scale adopted for England, Wales and Scotland in the 1840's. In 1854 the 1:2,500 scale was adopted for mapping urban areas and by 1896 it covered the whole of what were considered to be the cultivated parts of Great Britain. The published date given below is often some years later than the surveyed date. Before 1938, all OS maps were based on the Cassini Projection, with independent surveys of a single county or group of counties, giving rise to significant inaccuracies in outlying areas.

Map Name(s) and Date(s)



Historical Map - Segment A14



Order Details

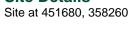
Order Number: Customer Ref: National Grid Reference: 451630, 357990 Slice: А Site Area (Ha): Search Buffer (m):

290988033_1_1 46924 21.38 100

> Tel: Fax:

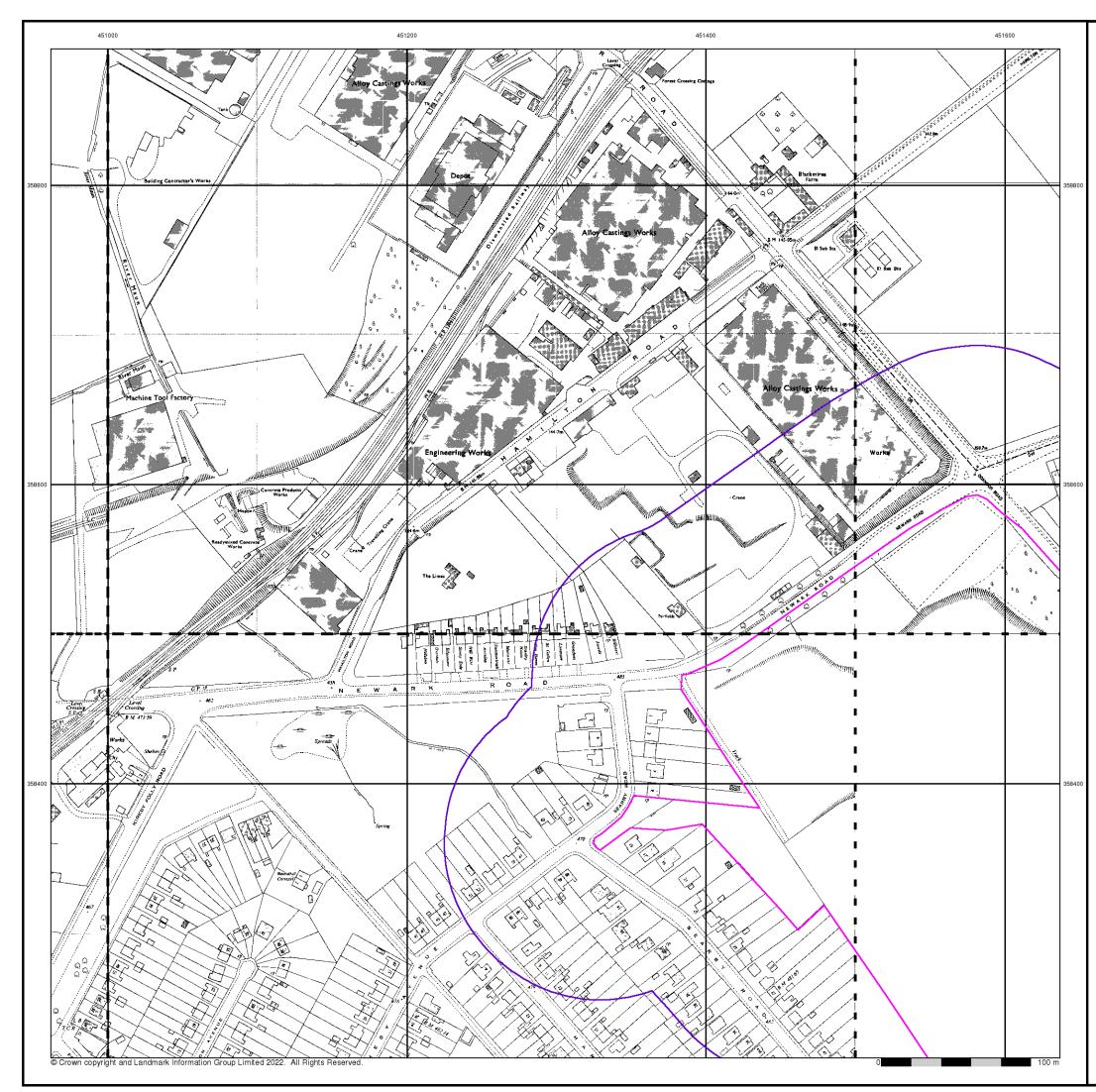
> Web:







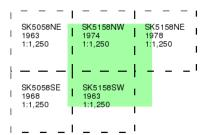
0844 844 9952 0844 844 9951 www.envirocheck.co.uk



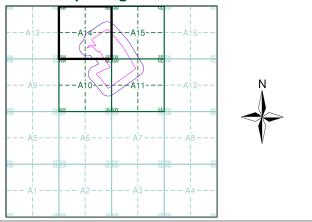
Ordnance Survey Plan Published 1963 - 1978 Source map scale - 1:1,250

The historical maps shown were reproduced from maps predominantly held at the scale adopted for England, Wales and Scotland in the 1840's. In 1854 the 1:2,500 scale was adopted for mapping urban areas and by 1896 it covered the whole of what were considered to be the cultivated parts of Great Britain. The published date given below is often some years later than the surveyed date. Before 1938, all OS maps were based on the Cassini Projection, with independent surveys of a single county or group of counties, giving rise to significant inaccuracies in outlying areas.

Map Name(s) and Date(s)



Historical Map - Segment A14

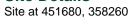


Order Details

Order Number: Customer Ref: National Grid Reference: 451630, 357990 Slice: А Site Area (Ha): Search Buffer (m): 100

290988033_1_1 46924 21.38



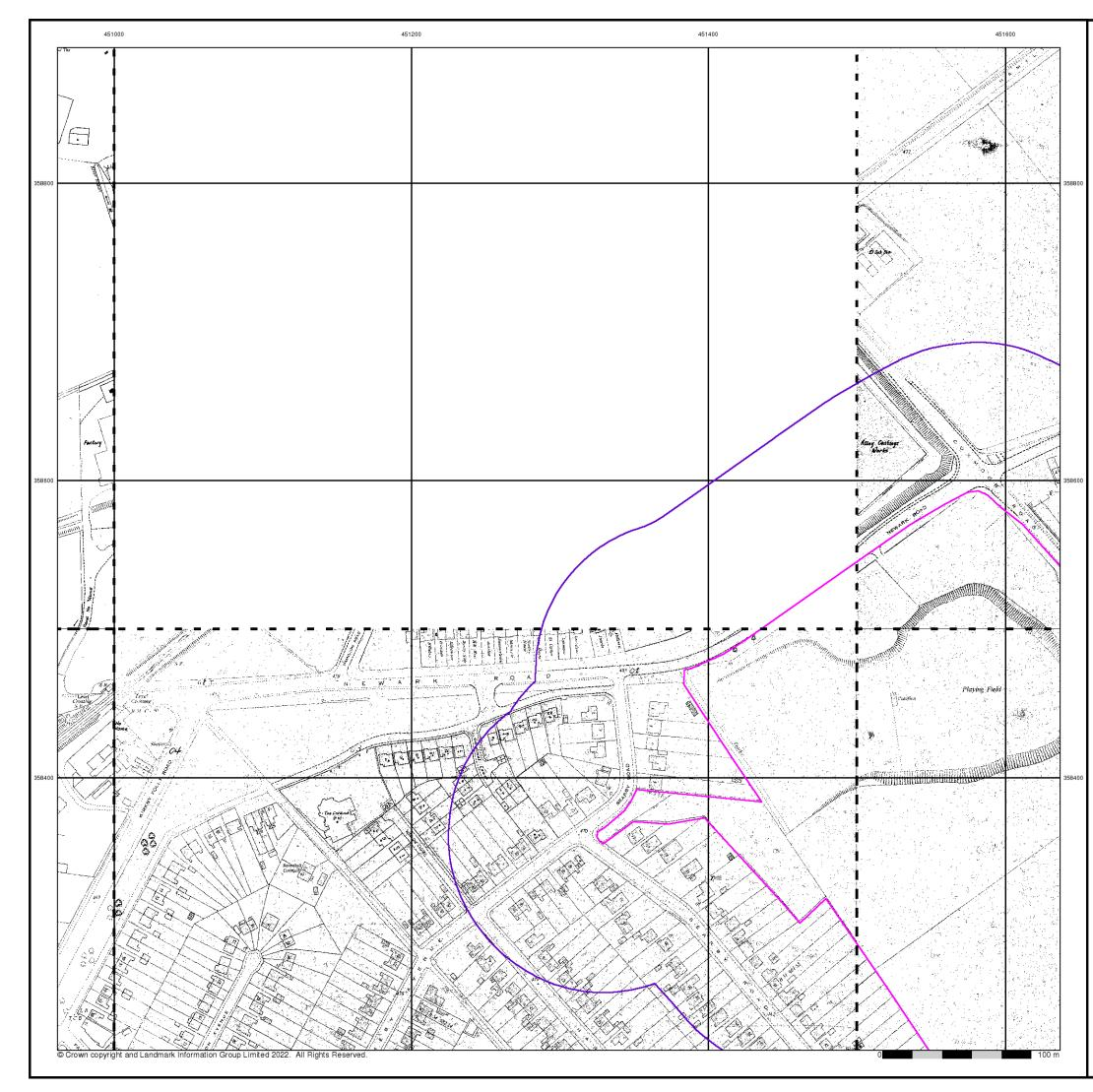




0844 844 9952 0844 844 9951 www.envirocheck.co.uk

Tel: Fax:

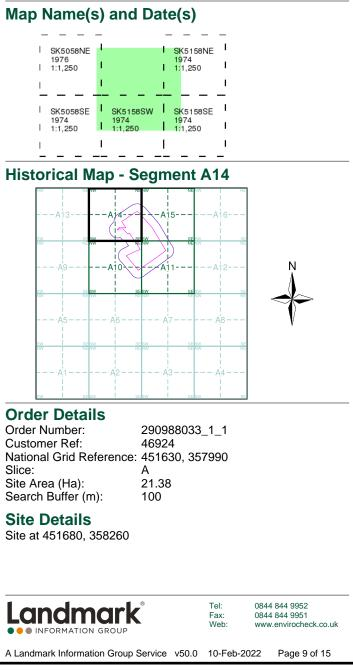
Web:

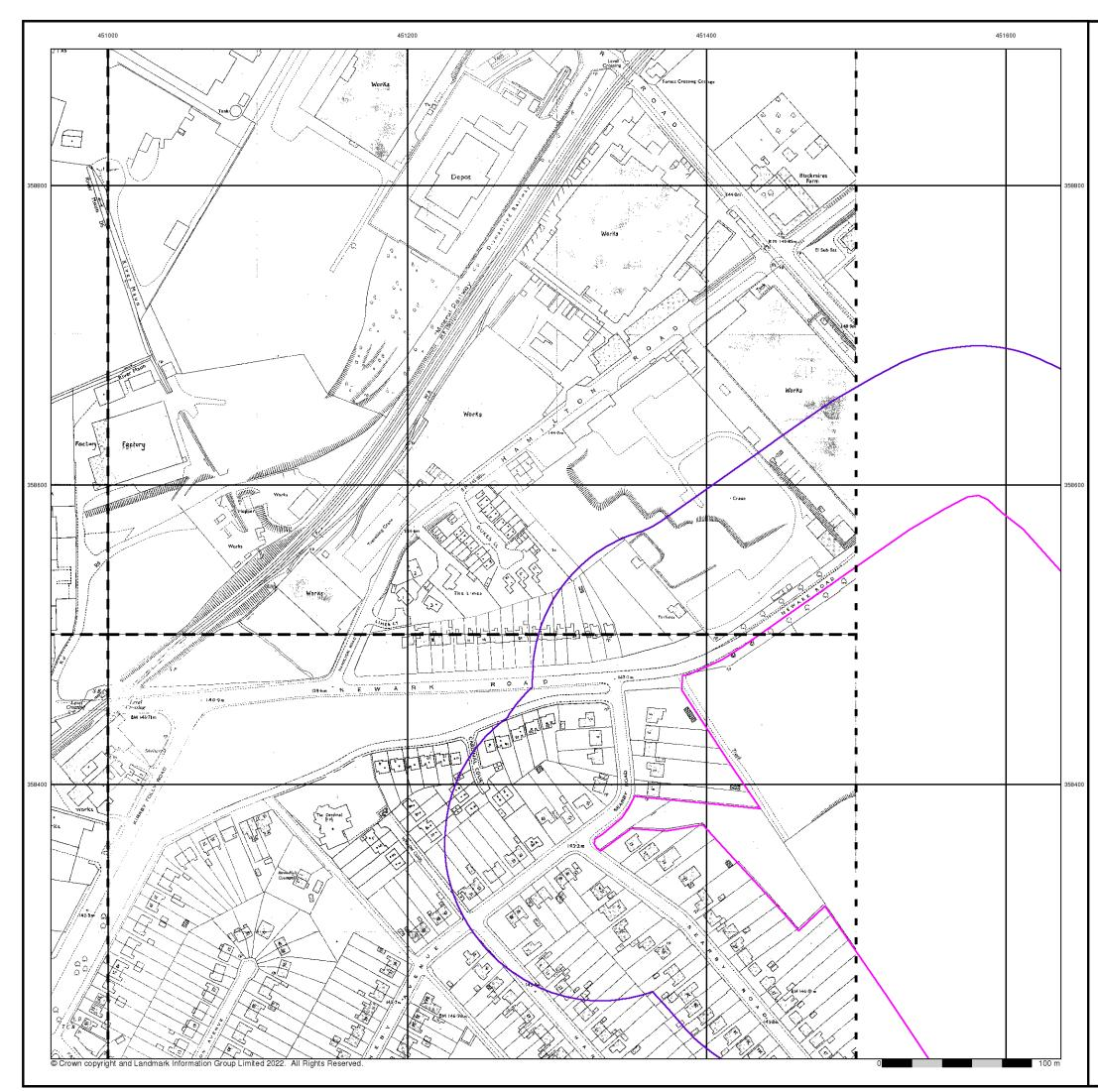


Supply of Unpublished Survey Information

Published 1974 - 1976 Source map scale - 1:1,250

SUSI maps (Supply of Unpublished Survey Information) were produced between 1972 and 1977, mainly for internal use at Ordnance Survey. These were more of a `work-in-progress' plan as they showed updates of individual areas on a map. These maps were unpublished, and they do not represent a single moment in time. They were produced at both 1:2,500 and 1:1,250 scales.





Additional SIMs

Published 1983 - 1986

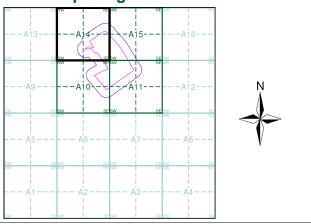
Source map scale - 1:1,250

The SIM cards (Ordnance Survey's Survey of Information on Microfilm') are further, minor editions of mapping which were produced and published in between the main editions as an area was updated. They date from 1947 to 1994, and contain detailed information on buildings, roads and land-use. These maps were produced at both 1:2,500 and 1:1,250 scales.

Map Name(s) and Date(s)

·		_
SK5058NE 1986 1:1,250	SK5158NW 1986 1 1:1,250	I I
1	1	1
		-
SK5058SE	– – – I _{SK5158SW}	- I
SK5058SE 1986 1:1,250	I SK5158SW 1983 I 1:1,250	-

Historical Map - Segment A14



Order Details

Order Number: Customer Ref: National Grid Reference: 451630, 357990 Slice: А Site Area (Ha): Search Buffer (m): 100

290988033_1_1 46924 21.38

Site Details

Site at 451680, 358260

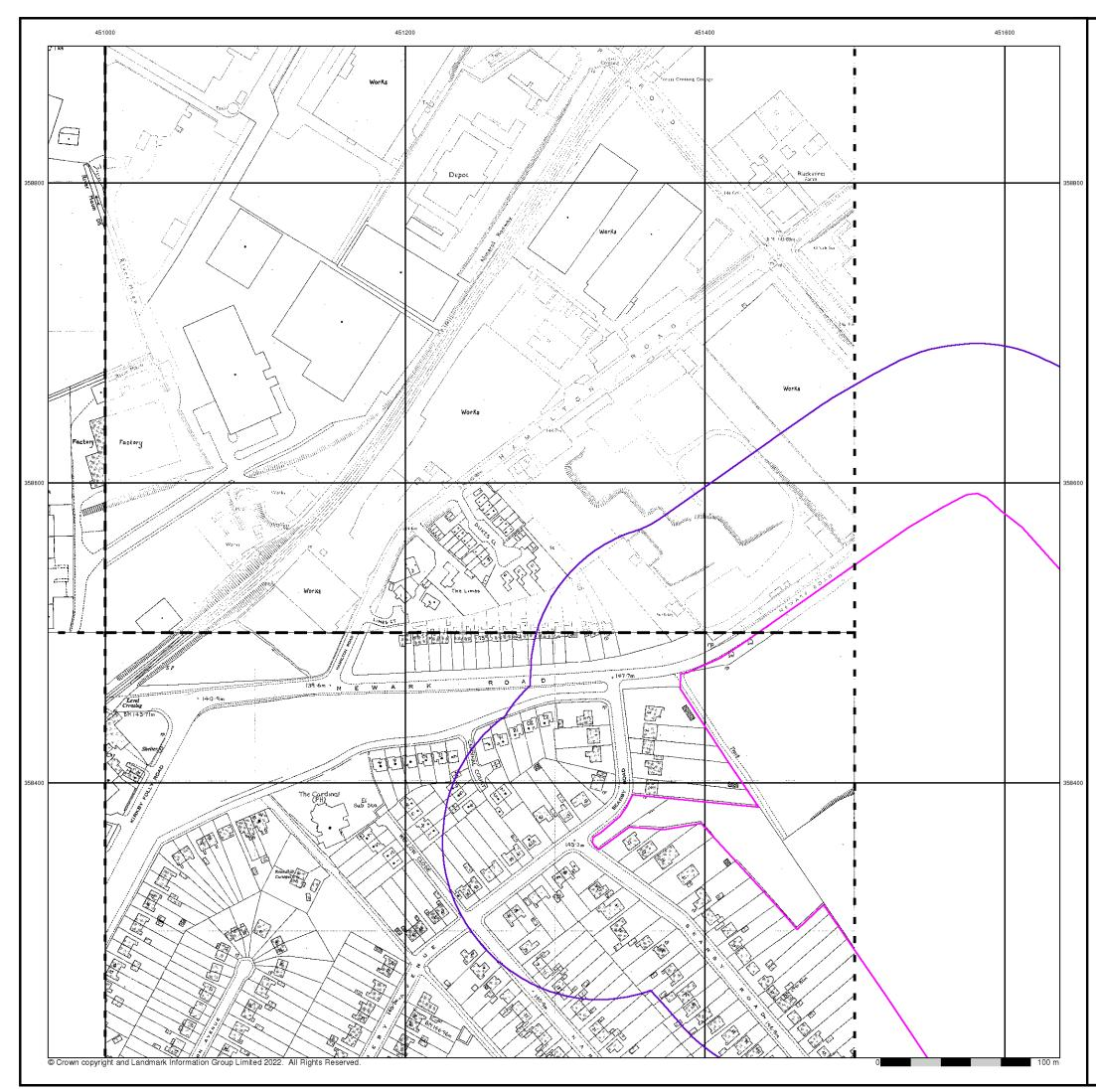


0844 844 9952 0844 844 9951 www.envirocheck.co.uk

A Landmark Information Group Service v50.0 10-Feb-2022 Page 10 of 15

Tel: Fax:

Web:



Additional SIMs

Published 1985 - 1992

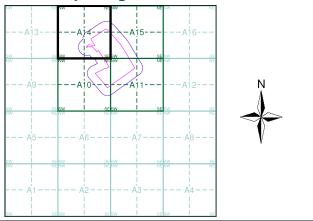
Source map scale - 1:1,250

The SIM cards (Ordnance Survey's Survey of Information on Microfilm') are further, minor editions of mapping which were produced and published in between the main editions as an area was updated. They date from 1947 to 1994, and contain detailed information on buildings, roads and land-use. These maps were produced at both 1:2,500 and 1:1,250 scales.

Map Name(s) and Date(s)

·		_
SK5058NE 1989 1:1,250	SK5158NW 1992 1 1:1,250	ı I
I	1	1
		-
	I SK5158SW	1
	1985 1:1,250	1
	I	1

Historical Map - Segment A14



Order Details

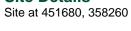
Order Number: Customer Ref: National Grid Reference: 451630, 357990 Slice: Site Area (Ha): Search Buffer (m):

290988033_1_1 46924 А 21.38 100

> Tel: Fax:

> Web:

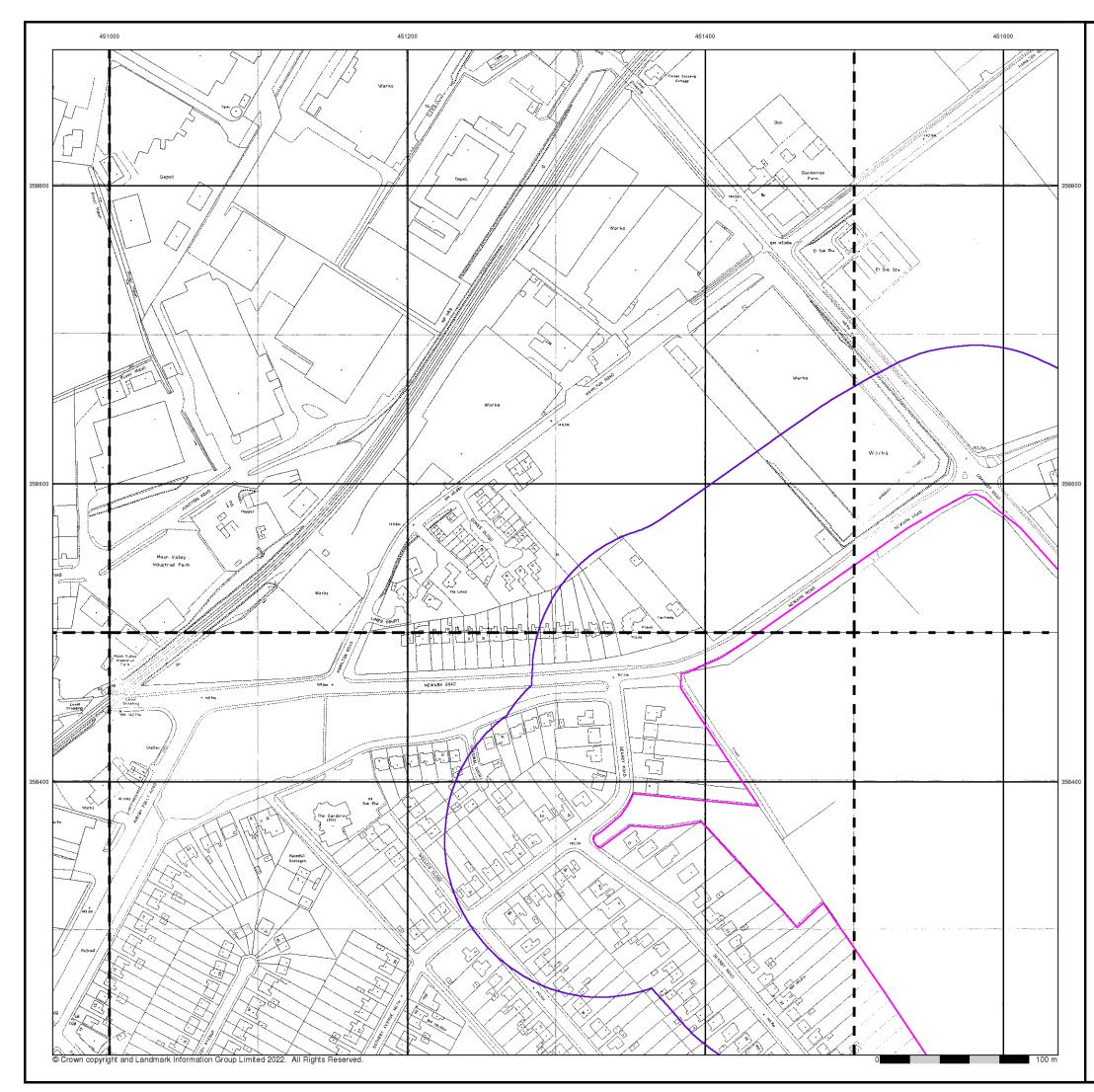
Site Details





0844 844 9952

0844 844 9951 www.envirocheck.co.uk



Large-Scale National Grid Data

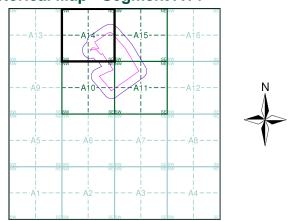
Published 1994 Source map scale - 1:1,250

'Large Scale National Grid Data' superseded SIM cards (Ordnance Survey's 'Survey of Information on Microfilm') in 1992, and continued to be produced until 1999. These maps were the fore-runners of digital mapping and so provide detailed information on houses and roads, but tend to show less topographic features such as vegetation. These maps were produced at both 1:2,500 and 1:1,250 scales.

Map Name(s) and Date(s)

·			-
SK5058NE	SK5158NW	SK5158NE	I
1994 1:1,250	1994 1:1,250	1994 1:1,250	I
I	1	1	I
			•
SK5058SE	SK5158SW	SK5158SE	I
1994 1:1,250	1994 1:1,250	1994 1:1,250	I
I	I	1	I

Historical Map - Segment A14



Order Details

Order Number: Customer Ref: National Grid Reference: 451630, 357990 Slice: Site Area (Ha): Search Buffer (m):

290988033_1_1 46924 А 21.38 100

Tel:







0844 844 9952 0844 844 9951

Fax: Web: www.envirocheck.co.uk

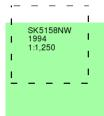


Large-Scale National Grid Data Published 1994

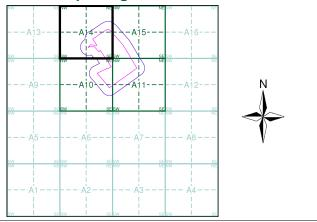
Source map scale - 1:1,250

'Large Scale National Grid Data' superseded SIM cards (Ordnance Survey's 'Survey of Information on Microfilm') in 1992, and continued to be produced until 1999. These maps were the fore-runners of digital mapping and so provide detailed information on houses and roads, but tend to show less topographic features such as vegetation. These maps were produced at both 1:2,500 and 1:1,250 scales.

Map Name(s) and Date(s)



Historical Map - Segment A14

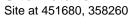


Order Details

Order Number: Customer Ref: National Grid Reference: 451630, 357990 Slice: Site Area (Ha): Search Buffer (m):

290988033_1_1 46924 А 21.38 100





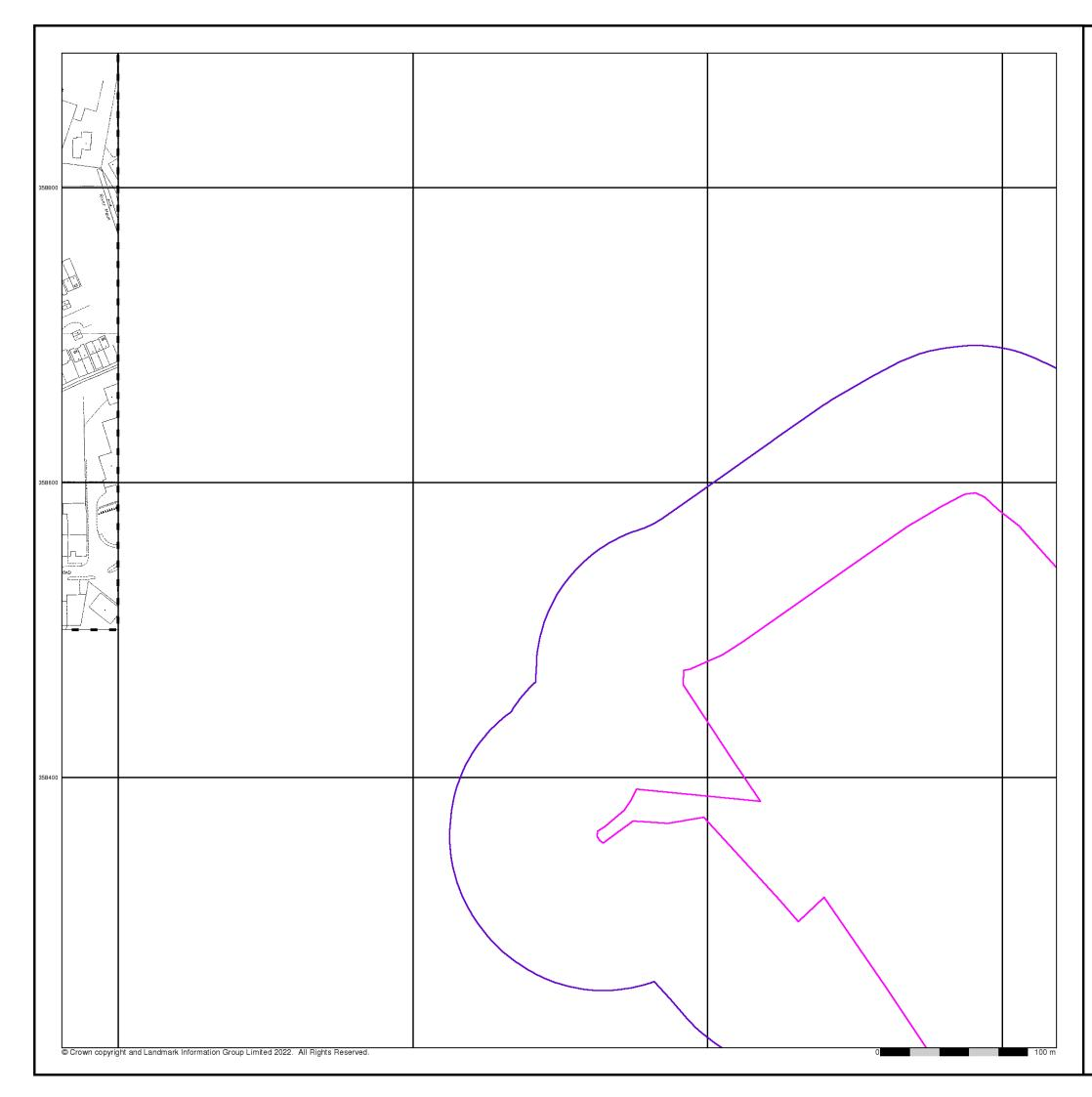


0844 844 9952 0844 844 9951 www.envirocheck.co.uk

A Landmark Information Group Service v50.0 10-Feb-2022 Page 13 of 15

Tel: Fax:

Web:

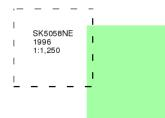


Large-Scale National Grid Data Published 1996

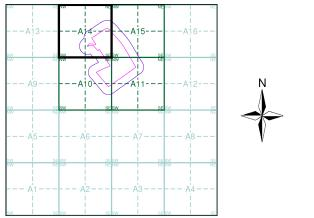
Source map scale - 1:1,250

'Large Scale National Grid Data' superseded SIM cards (Ordnance Survey's 'Survey of Information on Microfilm') in 1992, and continued to be produced until 1999. These maps were the fore-runners of digital mapping and so provide detailed information on houses and roads, but tend to show less topographic features such as vegetation. These maps were produced at both 1:2,500 and 1:1,250 scales.

Map Name(s) and Date(s)



Historical Map - Segment A14



Order Details

Order Number: Customer Ref: National Grid Reference: 451630, 357990 Slice: Site Area (Ha): Search Buffer (m):

290988033_1_1 46924 А 21.38 100



Site at 451680, 358260



0844 844 9952 0844 844 9951 www.envirocheck.co.uk

Tel: Fax: Web:



451200

451400



© Copyright Getmapping plc

• LANDMARK INFORMATION GROUP®

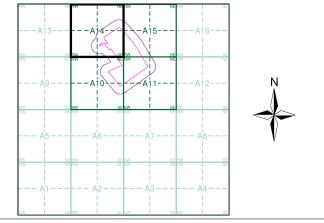
Historical Aerial Photography

Published 1999

451600

This aerial photography was produced by Getmapping, these vertical aerial photographs provide a seamless, full colour survey of the whole of Great Britain

Historical Aerial Photography - Segment A14



Order Details

Order Number:290988033_1_1Customer Ref:46924National Grid Reference:451630, 357990Slice:ASite Area (Ha):21.38Search Buffer (m):100

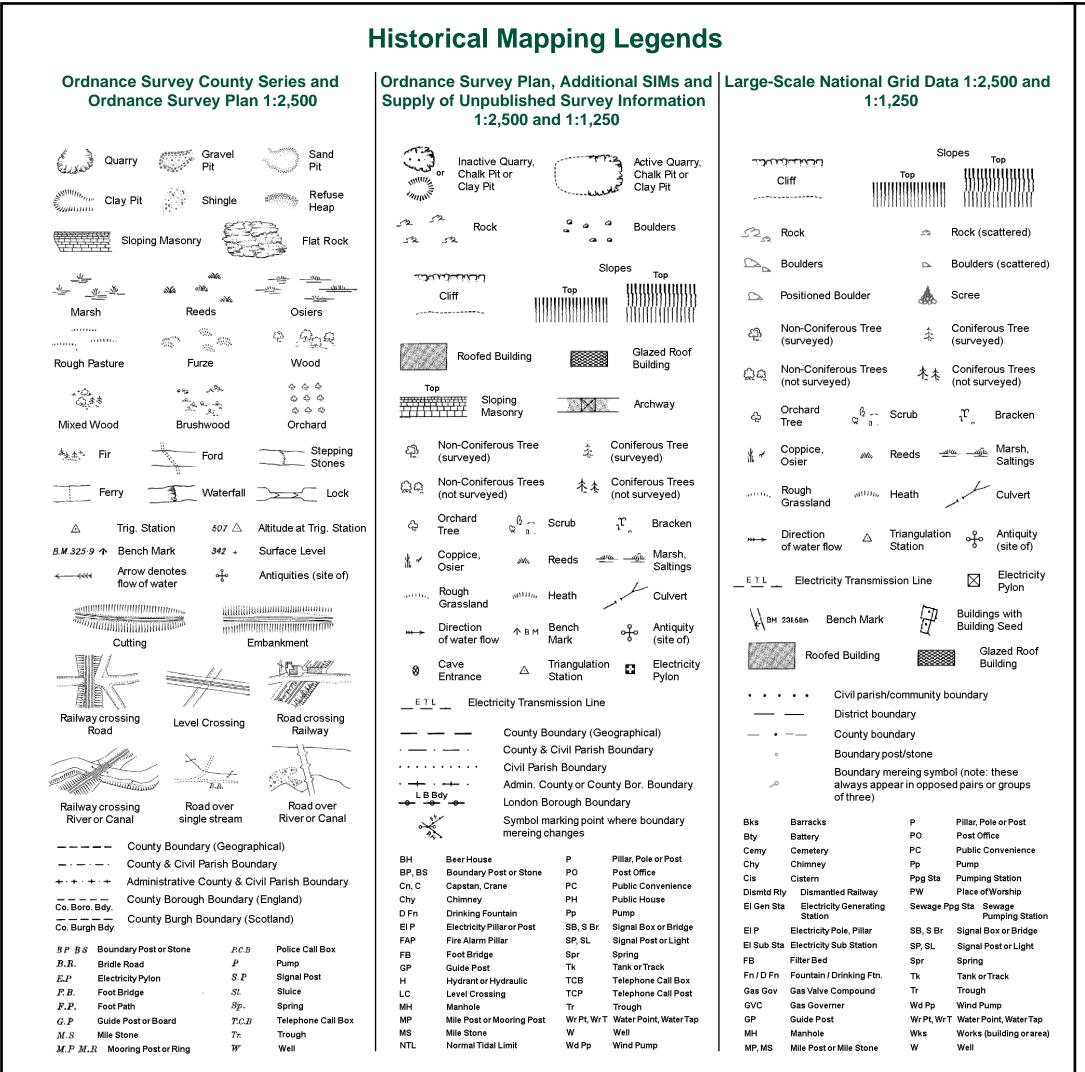
Site Details

Site at 451680, 358260



Tel: 08 Fax: 08 Web: ww

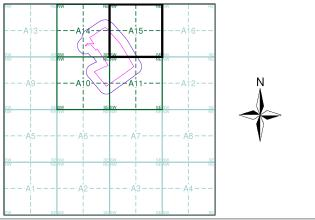
0844 844 9952 0844 844 9951 www.envirocheck.co.uk



Historical Mapping & Photography included:

Mapping Type	Scale	Date	Pg
Nottinghamshire	1:2,500	1878	2
Nottinghamshire	1:2,500	1899 - 1900	3
Nottinghamshire	1:2,500	1916	4
Nottinghamshire	1:2,500	1939	5
Ordnance Survey Plan	1:1,250	1958	6
Ordnance Survey Plan	1:2,500	1959 - 1961	7
Supply of Unpublished Survey Information	1:1,250	1974	8
Ordnance Survey Plan	1:1,250	1978	9
Large-Scale National Grid Data	1:1,250	1994	10
Large-Scale National Grid Data	1:2,500	1994	11
Historical Aerial Photography	1:2,500	1999	12

Historical Map - Segment A15



Order Details

Order Number: Customer Ref: National Grid Reference: 451630, 357990 Slice Site Area (Ha): Search Buffer (m):

290988033_1_1 46924 Α 21.38 100

Tel

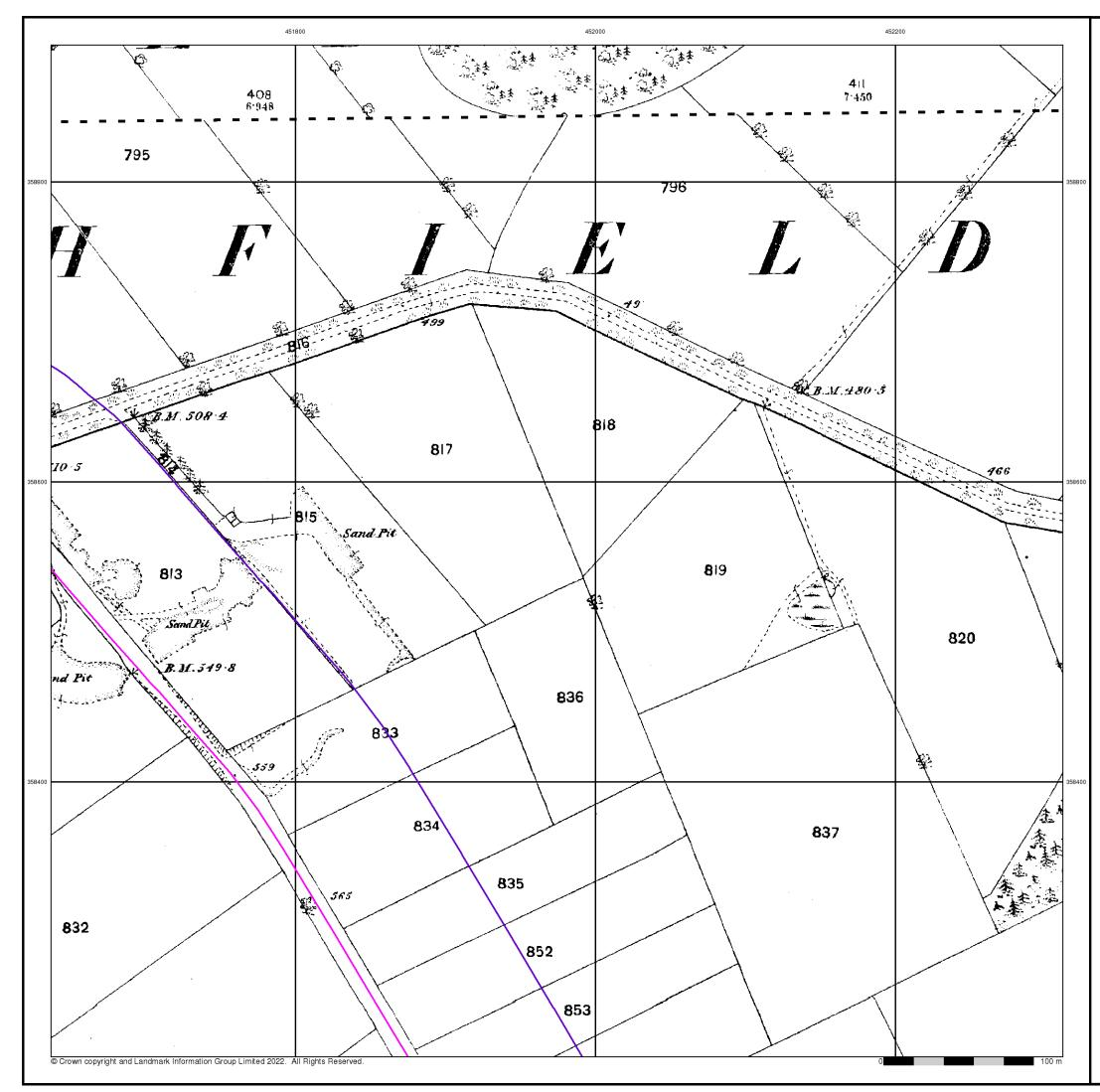
Fax: Web

Site Details Site at 451680, 358260



0844 844 9952 0844 844 9951 virocheck.co.uk

A Landmark Information Group Service v50.0 10-Feb-2022 Page 1 of 12




Nottinghamshire

Published 1878

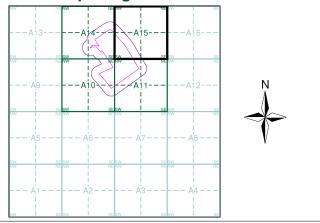
Source map scale - 1:2,500

The historical maps shown were reproduced from maps predominantly held at the scale adopted for England, Wales and Scotland in the 1840's. In 1854 the 1:2,500 scale was adopted for mapping urban areas and by 1896 it covered the whole of what were considered to be the cultivated parts of Great Britain. The published date given below is often some years later than the surveyed date. Before 1938, all OS maps were based on the Cassini Projection, with independent surveys of a single county or group of counties, giving rise to significant inaccuracies in outlying areas.

Map Name(s) and Date(s)



Historical Map - Segment A15



Order Details

 Order Number:
 290988033_1_1

 Customer Ref:
 46924

 National Grid Reference:
 451630, 357990

 Slice:
 A

 Site Area (Ha):
 21.38

 Search Buffer (m):
 100

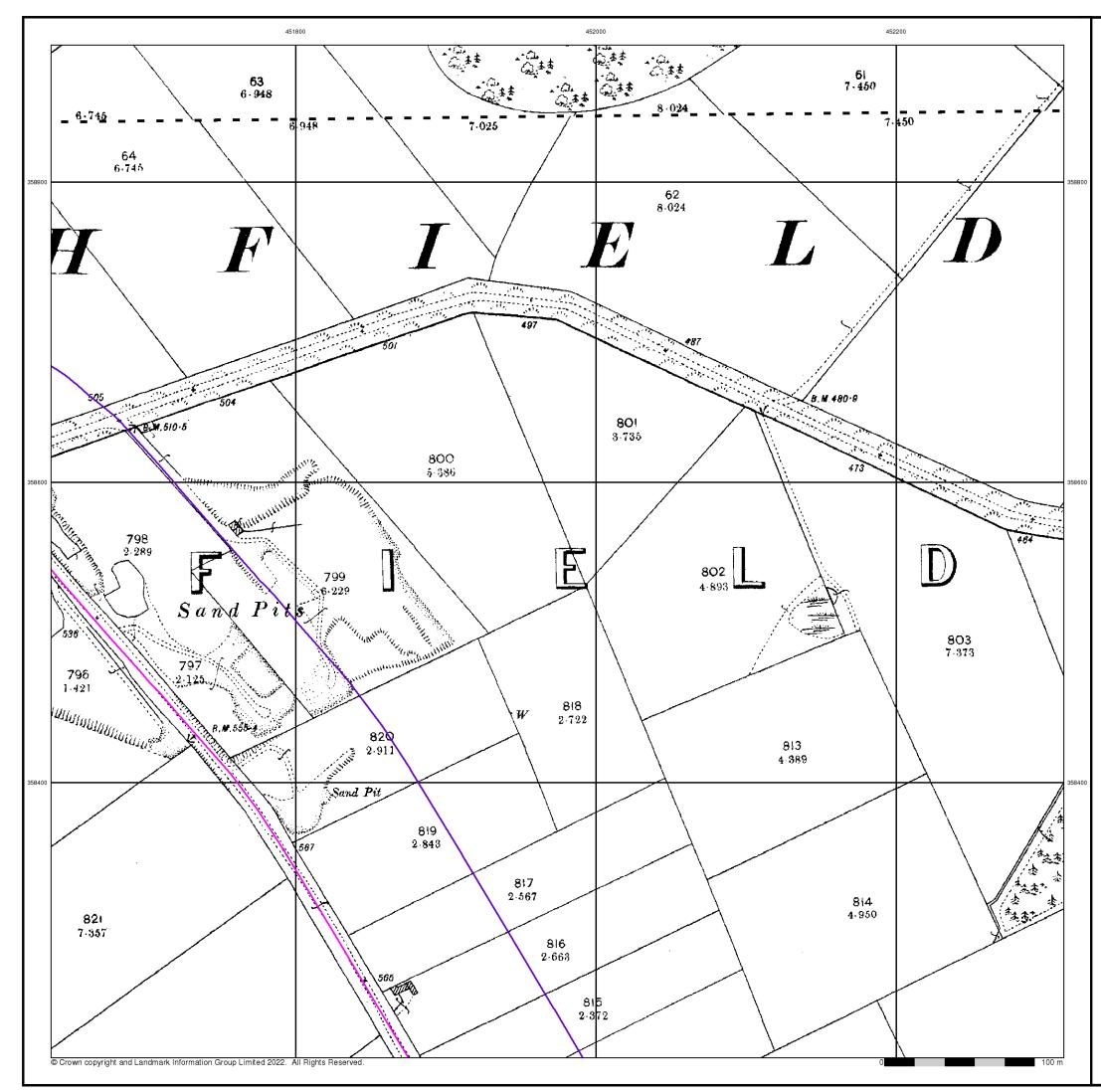
Site Details Site at 451680, 358260



0844 844 9952 0844 844 9951 www.envirocheck.co.uk

A Landmark Information Group Service v50.0 10-Feb-2022 Page 2 of 12

Tel: Fax: Web:




Nottinghamshire

Published 1899 - 1900

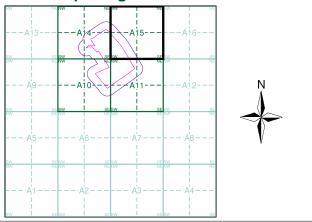
Source map scale - 1:2,500

The historical maps shown were reproduced from maps predominantly held at the scale adopted for England, Wales and Scotland in the 1840's. In 1854 the 1:2,500 scale was adopted for mapping urban areas and by 1896 it covered the whole of what were considered to be the cultivated parts of Great Britain. The published date given below is often some years later than the surveyed date. Before 1938, all OS maps were based on the Cassini Projection, with independent surveys of a single county or group of counties, giving rise to significant inaccuracies in outlying areas.

Map Name(s) and Date(s)



Historical Map - Segment A15



Order Details

 Order Number:
 290988033_1_1

 Customer Ref:
 46924

 National Grid Reference:
 451630, 357990

 Slice:
 A

 Site Area (Ha):
 21.38

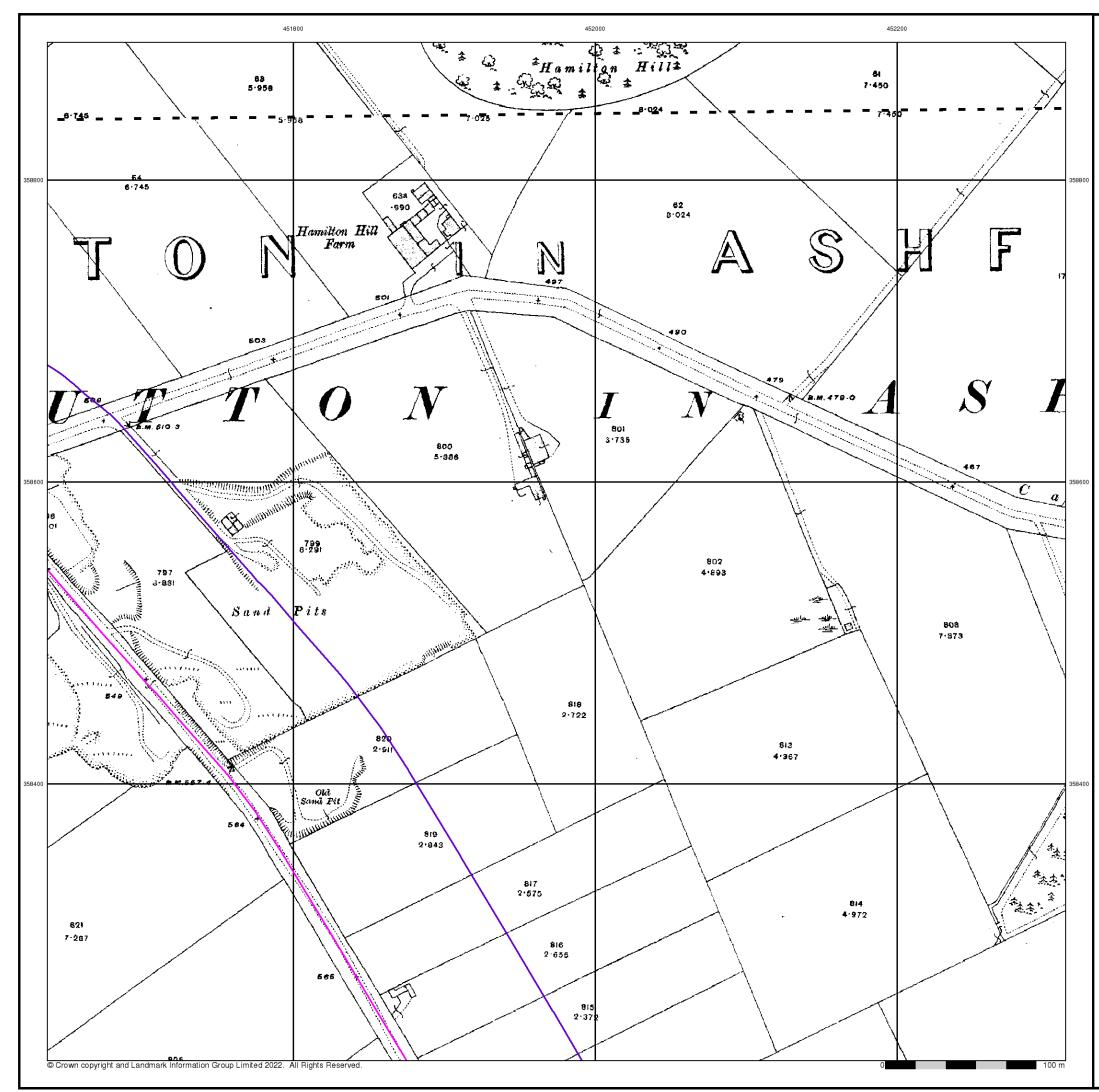
 Search Buffer (m):
 100

Site Details Site at 451680, 358260



Tel: 08 Fax: 08 Web: w

0844 844 9952 0844 844 9951 www.envirocheck.co.uk




Nottinghamshire

Published 1916

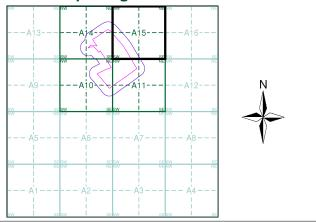
Source map scale - 1:2,500

The historical maps shown were reproduced from maps predominantly held at the scale adopted for England, Wales and Scotland in the 1840's. In 1854 the 1:2,500 scale was adopted for mapping urban areas and by 1896 it covered the whole of what were considered to be the cultivated parts of Great Britain. The published date given below is often some years later than the surveyed date. Before 1938, all OS maps were based on the Cassini Projection, with independent surveys of a single county or group of counties, giving rise to significant inaccuracies in outlying areas.

Map Name(s) and Date(s)



Historical Map - Segment A15



Order Details

Order Number: 290988033_1_1 Customer Ref: 46924 National Grid Reference: 451630, 357990 Slice: А Site Area (Ha): Search Buffer (m): 21.38 100

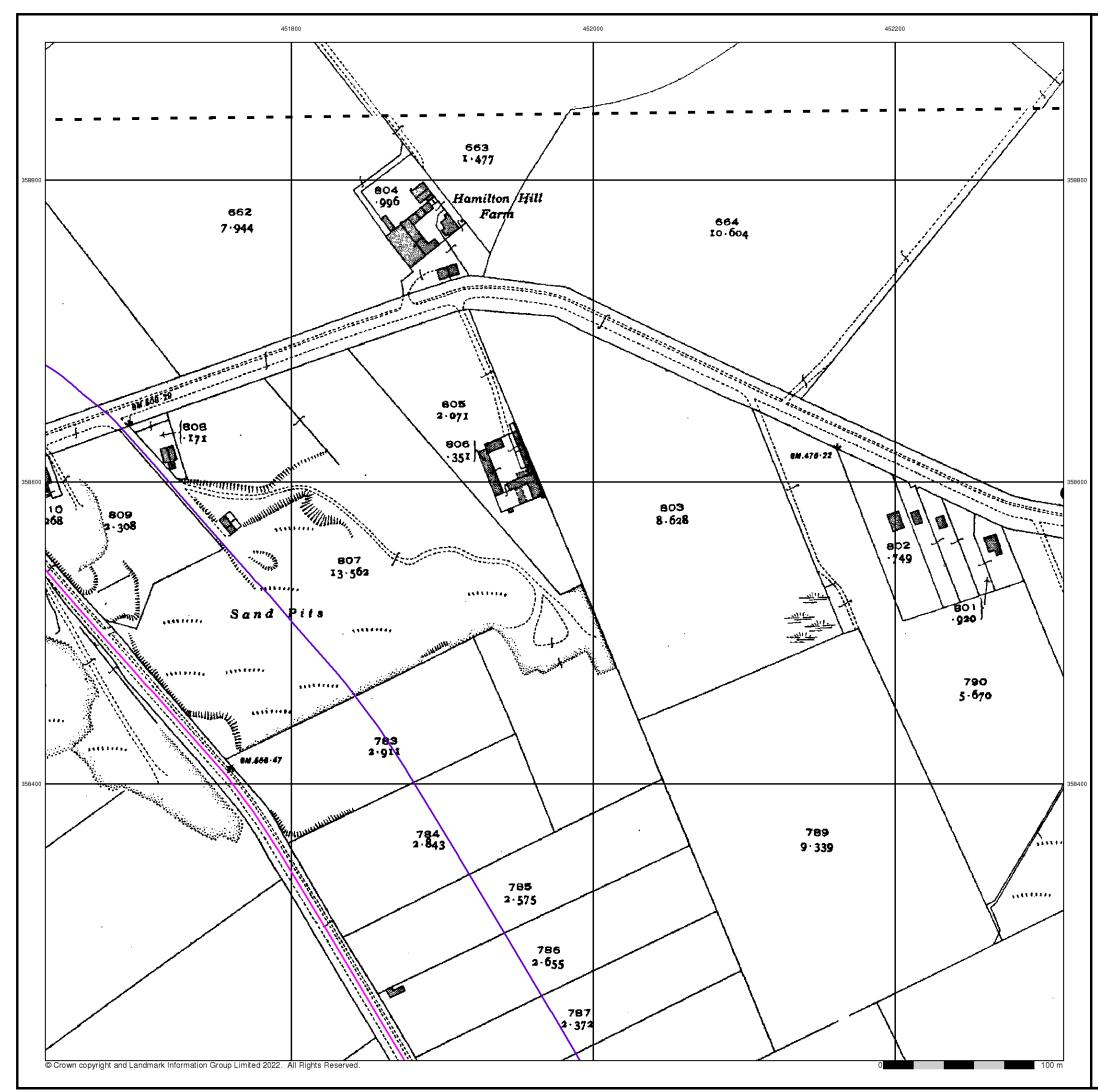
Tel: Fax: Web:





0844 844 9952 0844 844 9951 www.envirocheck.co.uk

A Landmark Information Group Service v50.0 10-Feb-2022 Page 4 of 12



Envirocheck[®] LANDMARK INFORMATION GROUP[®]


Nottinghamshire

Published 1939


Source map scale - 1:2,500

The historical maps shown were reproduced from maps predominantly held at the scale adopted for England, Wales and Scotland in the 1840's. In 1854 the 1:2,500 scale was adopted for mapping urban areas and by 1896 it covered the whole of what were considered to be the cultivated parts of Great Britain. The published date given below is often some years later than the surveyed date. Before 1938, all OS maps were based on the Cassini Projection, with independent surveys of a single county or group of counties, giving rise to significant inaccuracies in outlying areas.

Map Name(s) and Date(s)



Historical Map - Segment A15



Order Details

Order Number: 290988033_1_1 Customer Ref: 46924 National Grid Reference: 451630, 357990 Slice: А Site Area (Ha): Search Buffer (m): 21.38 100

Site Details Site at 451680, 358260

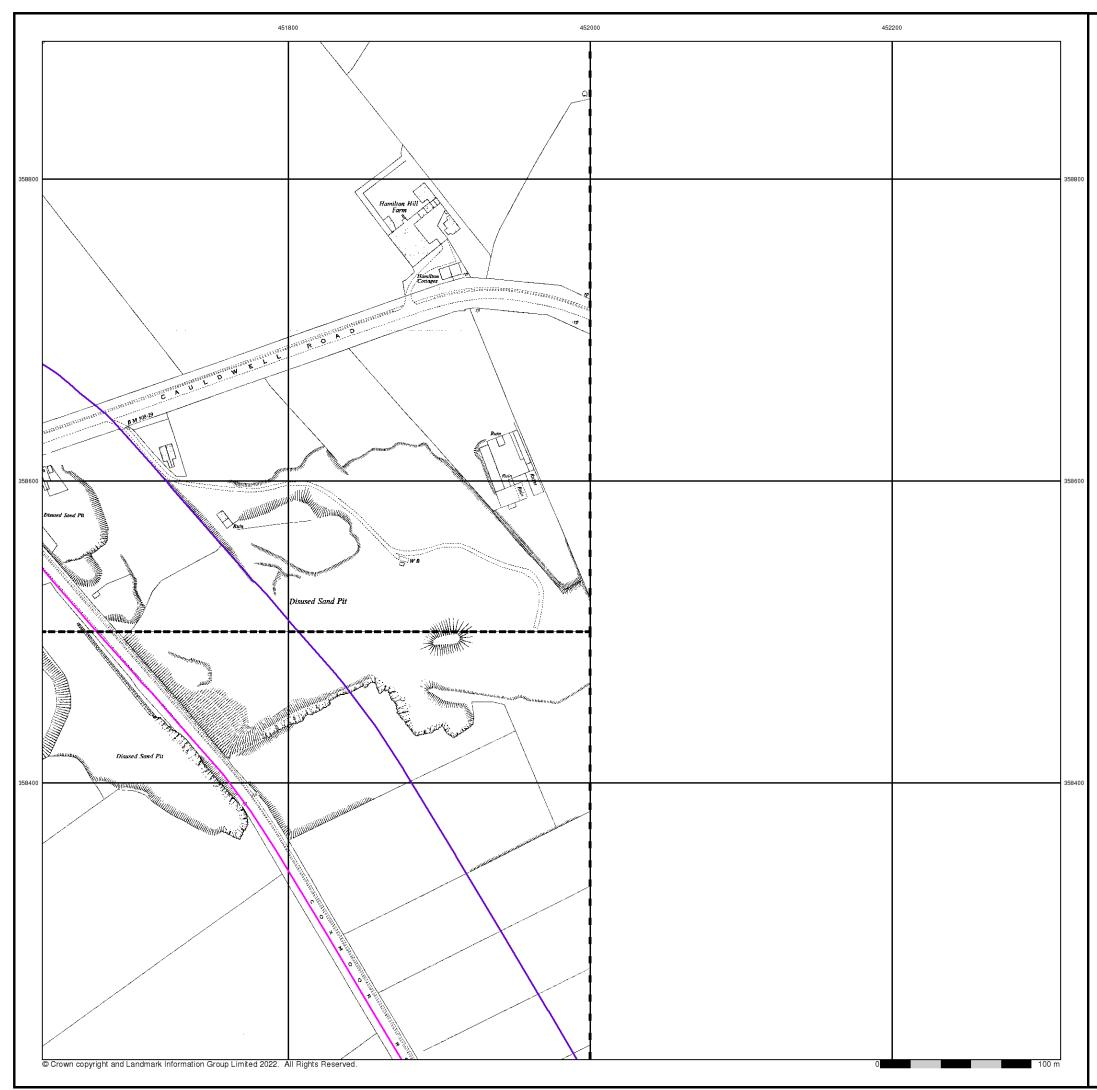


0844 844 9952

Tel: Fax: Web:

0844 844 9951 www.envirocheck.co.uk

A Landmark Information Group Service v50.0 10-Feb-2022 Page 5 of 12




Ordnance Survey Plan

Published 1958

Source map scale - 1:1,250

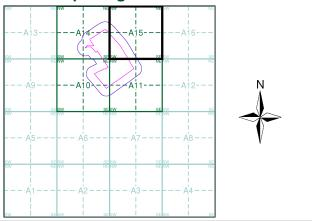
The historical maps shown were reproduced from maps predominantly held at the scale adopted for England, Wales and Scotland in the 1840's. In 1854 the 1:2,500 scale was adopted for mapping urban areas and by 1896 it covered the whole of what were considered to be the cultivated parts of Great Britain. The published date given below is often some years later than the surveyed date. Before 1938, all OS maps were based on the Cassini Projection, with independent surveys of a single county or group of counties, giving rise to significant inaccuracies in outlying areas.

Map Name(s) and Date(s)



I _ _ I

Historical Map - Segment A15



Order Details

Order Number: 290988033_1_1 Customer Ref: 46924 National Grid Reference: 451630, 357990 Slice: А Site Area (Ha): Search Buffer (m): 21.38 100

Site Details Site at 451680, 358260

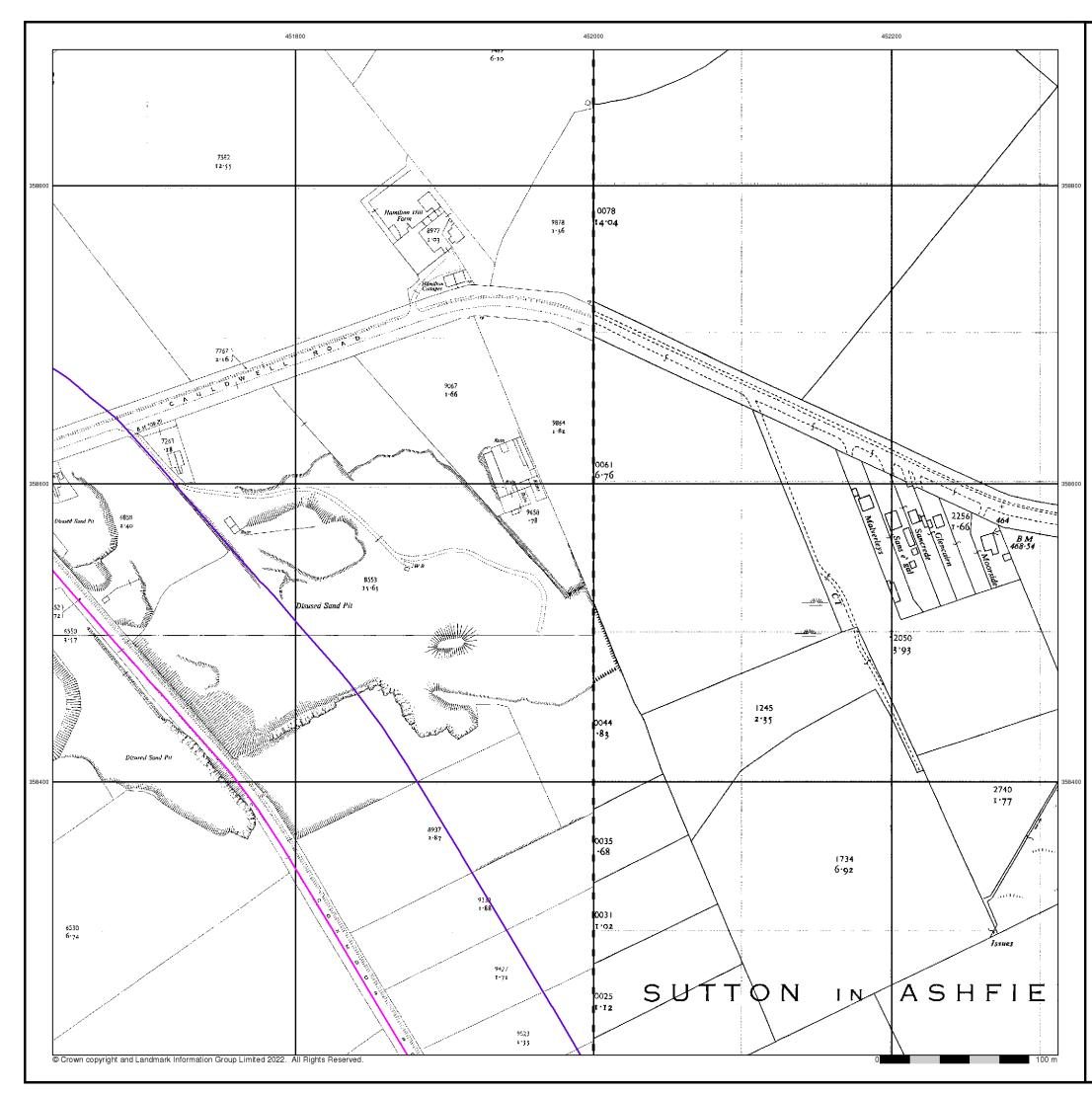


0844 844 9952

Tel: Fax: Web:

0844 844 9951 www.envirocheck.co.uk

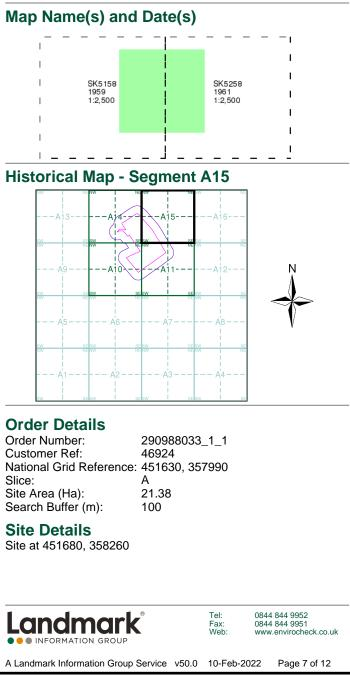
A Landmark Information Group Service v50.0 10-Feb-2022 Page 6 of 12

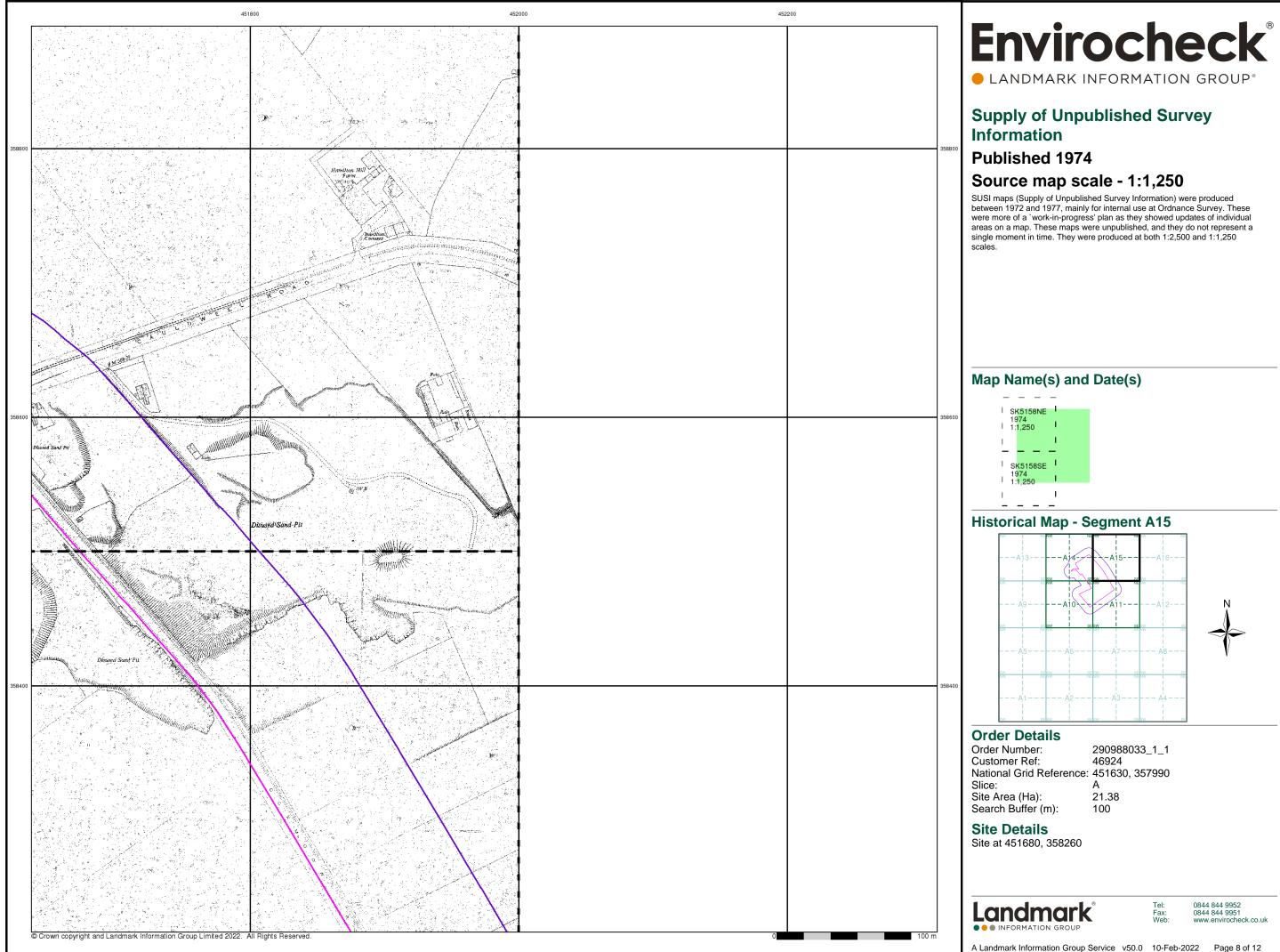


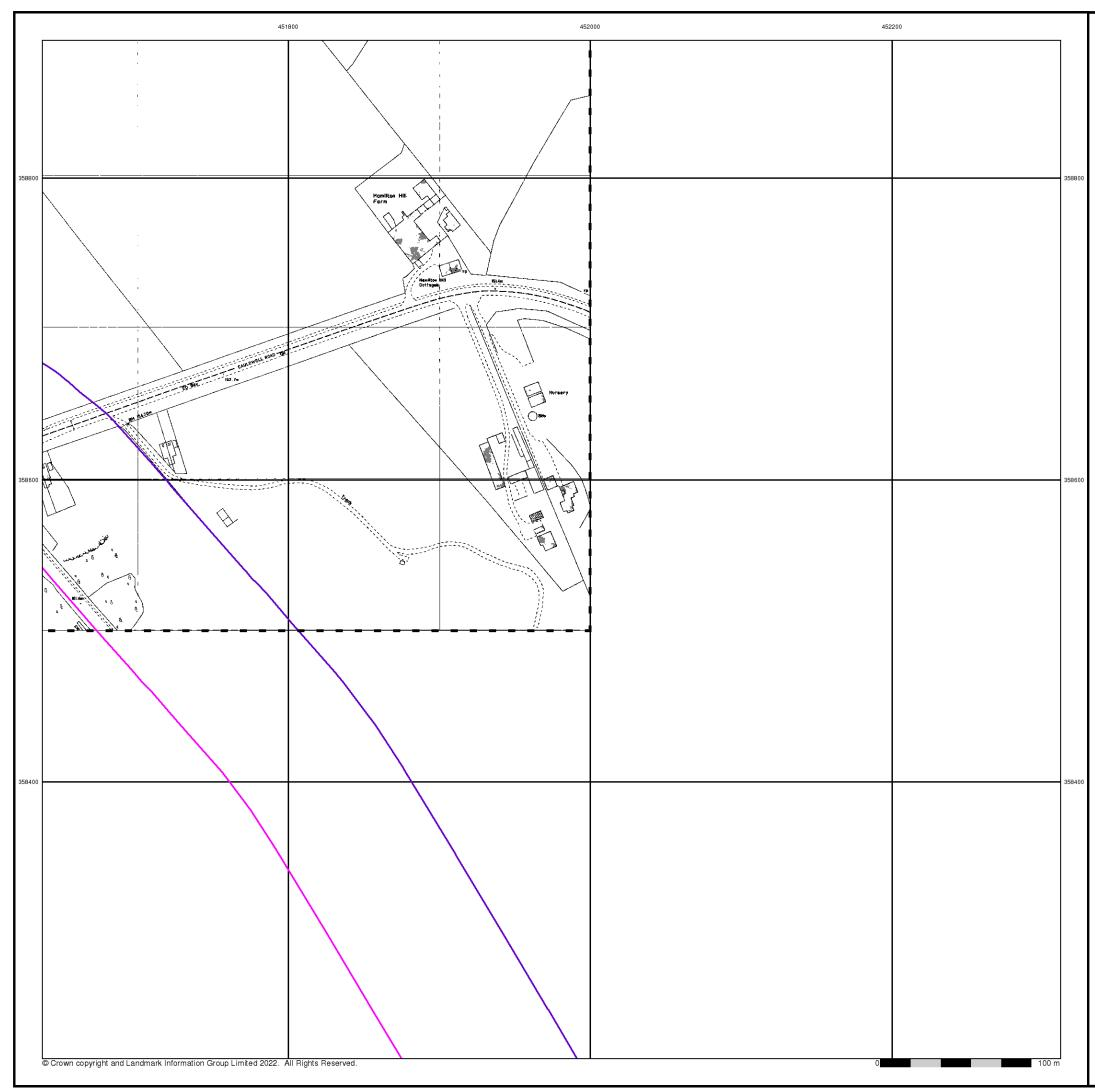
• LANDMARK INFORMATION GROUP*

Ordnance Survey Plan Published 1959 - 1961 Source map scale - 1:2,500

The historical maps shown were reproduced from maps predominantly held at the scale adopted for England, Wales and Scotland in the 1840's. In 1854 the 1:2,500 scale was adopted for mapping urban areas and by 1896 it covered the whole of what were considered to be the cultivated parts of Great Britain. The published date given below is often some years later than the surveyed date. Before 1938, all OS maps were based on the Cassini Projection, with independent surveys of a single county or group of counties, giving rise to significant inaccuracies in outlying areas.







Ordnance Survey Plan

Published 1978

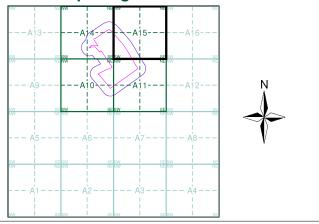
Source map scale - 1:1,250

The historical maps shown were reproduced from maps predominantly held at the scale adopted for England, Wales and Scotland in the 1840's. In 1854 the 1:2,500 scale was adopted for mapping urban areas and by 1896 it covered the whole of what were considered to be the cultivated parts of Great Britain. The published date given below is often some years later than the surveyed date. Before 1938, all OS maps were based on the Cassini Projection, with independent surveys of a single county or group of counties, giving rise to significant inaccuracies in outlying areas.

Map Name(s) and Date(s)

- - - 1 1 250

Historical Map - Segment A15



Order Details

Order Number: Customer Ref: 46924 National Grid Reference: 451630, 357990 Slice: А Site Area (Ha): Search Buffer (m): 21.38 100

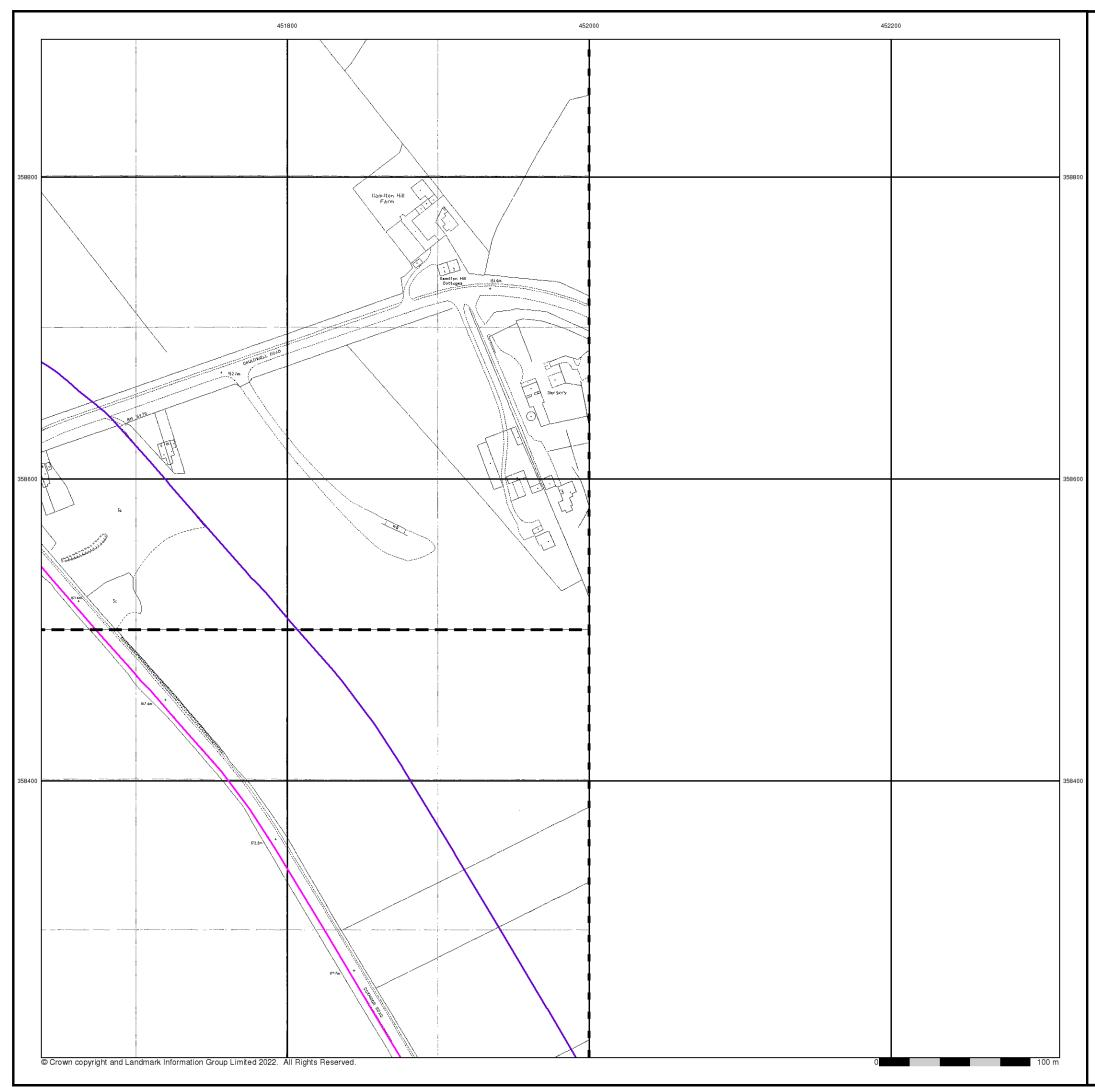
290988033_1_1

Tel: Fax: Web:





0844 844 9952 0844 844 9951 www.envirocheck.co.uk




Large-Scale National Grid Data Published 1994

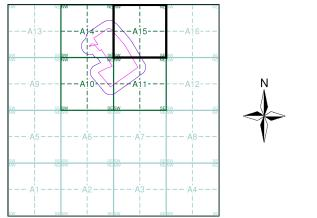
Source map scale - 1:1,250

'Large Scale National Grid Data' superseded SIM cards (Ordnance Survey's 'Survey of Information on Microfilm') in 1992, and continued to be produced until 1999. These maps were the fore-runners of digital mapping and so provide detailed information on houses and roads, but tend to show less topographic features such as vegetation. These maps were produced at both 1:2,500 and 1:1,250 scales.

Map Name(s) and Date(s)



Historical Map - Segment A15



Order Details

Order Number: Customer Ref: National Grid Reference: 451630, 357990 Slice: А Site Area (Ha): Search Buffer (m): 100

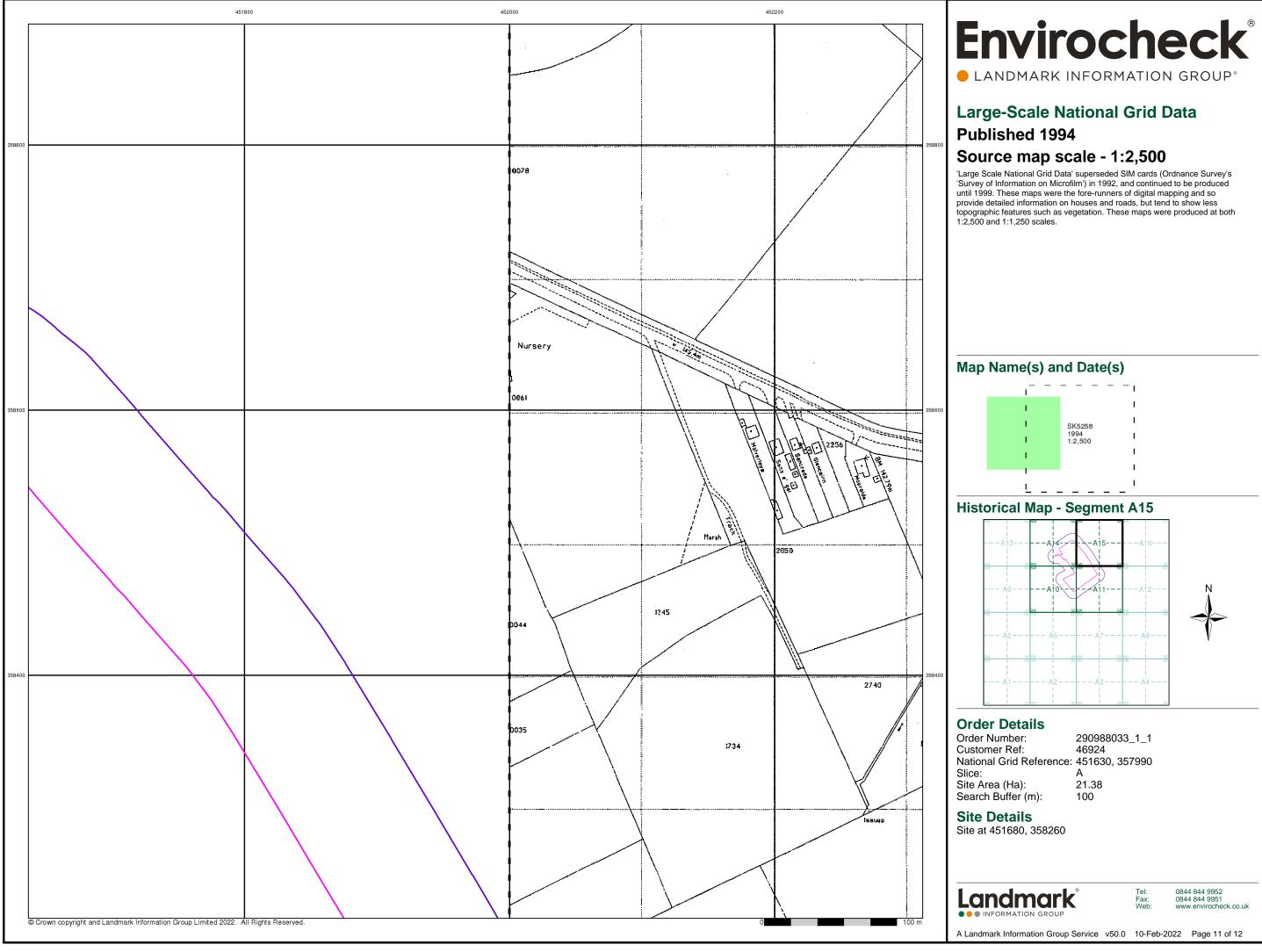
290988033_1_1 46924 21.38





Tel: Fax: Web:

0844 844 9952 0844 844 9951 www.envirocheck.co.uk





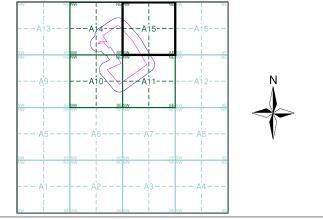
• LANDMARK INFORMATION GROUP*

Historical Aerial Photography

Published 1999

This aerial photography was produced by Getmapping, these vertical aerial photographs provide a seamless, full colour survey of the whole of Great Britain

Historical Aerial Photography - Segment A15



Order Details

Order Number:290988033_1_1Customer Ref:46924National Grid Reference:451630, 357990Slice:ASite Area (Ha):21.38Search Buffer (m):100

Site Details Site at 451680, 358260



0844 844 9952 0844 844 9951 www.envirocheck.co.uk

Tel: Fax: Web:



Envirocheck® Report:

Datasheet

Order Details:

Order Number: 290988033_1_1

Customer Reference: 46924

National Grid Reference: 451630, 357990

Slice:

Site Area (Ha): 21.38

Search Buffer (m): 1000

Site Details: Site at 451680, 358260

Client Details:

Mrs K Betson Eastwood & Partners Ltd St Andrews House 23 Kingfield Road Sheffield S11 9AS



Envirocheck

LANDMARK INFORMATION GROUP[®]

Contents

Report Section	Page Number
Summary	-
Agency & Hydrological	1
Waste	30
Hazardous Substances	39
Geological	40
Industrial Land Use	49
Sensitive Land Use	74
Data Currency	75
Data Suppliers	82
Useful Contacts	83

Introduction

The Environment Act 1995 has made site sensitivity a key issue, as the legislation pays as much attention to the pathways by which contamination could spread, and to the vulnerable targets of contamination, as it does the potential sources of contamination.

Tor this reason, Landmark's Site Sensitivity maps and Datasheet(s) place great emphasis on statutory data provided by the Environment Agency/Natural Resources Wales and the Scottish Environment Protection Agency; it also incorporates data from Natural England (and the Scottish and Welsh equivalents) and Local Authorities; and highlights hydrogeological features required by environmental and geotechnical consultants. It does not include any information concerning past uses of land. The datasheet is produced by querying the Landmark database to a distance defined by the client from a site boundary provided by the client. In this datasheet the National Grid References (NGRs) are rounded to the nearest 10m in accordance with Landmark's agreements with a number of Data Suppliers.

Copyright Notice

© Landmark Information Group Limited 2022. The Copyright on the information and data and its format as contained in this Envirocheck® Report ("Report") is the property of Landmark Information Group Limited ("Landmark") and several other Data Providers, including (but not limited to) Ordnance Survey, British Geological Survey, the Environme Agency/Natural Resources Wales and Natural England, and must not be reproduced in whole or in part by photocopying or any other method. The Report is supplied under ment

Agency/reduces version and values and values indication and must not be reproduced in whole of in part by photocopying of any other method. The Report is supplied under Landmark's Terms and Conditions accepted by the Customer. A copy of Landmark's Terms and Conditions can be found with the Index Map for this report. Additional copies of the Report may be obtained from Landmark, subject to Landmark's charges in force from time to time. The Copyright, design rights and any other intellectual rights shall remain the exclusive property of Landmark and /or other Data providers, whose Copyright material has been included in this Report. © Environment Agency & United Kingdom Research and Innovation 2022. © Natural Resources Wales & United Kingdom Research and Innovation 2022.

Natural England Copyright Notice

Site of Special Scientific Interest, National Nature Reserve, Ramsar, Special Protection Area, Special Conservation Area, Marine Nature Reserve data (derived from Ordnance Survey 1:10000 raster) is provided by, and used with the permission of, Natural England who retain the copyright and Intellectual Property Rights for the data.

Scottish Natural Heritage Copyright

Contains SNH information licensed under the Open Government Licence v3.0.

Ove Arup Copyright Notice

The Mining Instability data was obtained on licence from Ove Arup & Partners Limited (for further information, contact mining.review@arup.com). No reproduction or further use of such Data is to be made without the prior written consent of Ove Arup & Partners Limited. The supplied Mining Instability data is derived from publicly available records and other third party sources and neither Ove Arup & Partners nor Landmark warrant the accuracy or completeness of such information or data.

Stantec Copyright Notice

The cavity data presented has been extracted from the PBA (now Stantec UK Ltd) enhanced version of the original DEFRA national cavity databases. Stantec UK Ltd retain the copyright & intellectual property rights in the data. Whilst all reasonable efforts are made to check that the information contained in the cavity databases is accurate we do not warrant that the data is complete or error free. The information is based upon our own researches and those collated from a number of external sources and is continually being augmented and updated by Stantec UK Ltd. In no event shall Stantec UK Ltd or Landmark be liable for any loss or damage including, without limitation, indirect or consequential loss of damage including. loss or damage arising from the use of this data.

Radon Potential dataset Copyright Notice

Information supplied from a joint dataset compiled by The British Geological Survey and Public Health England.

Natural Resources Wales Copyright Notice

Contains Natural Resources Wales information © Natural Resources Wales and Database Right. All rights Reserved. Contains Ordnance Survey Data. Ordnance Survey Licence number 100019741. Crown Copyright and Database Right. Contains Natural Resources Wales information © Natural Resources Wales and Database Right. All rights Reserved. Some features of this information are based on digital spatial data licensed from the Centre for Ecology & Hydrology © NERC (CEH). Defra, Met Office and DARD Rivers Agency © Crown copyright. © Cranfield University. © James Hutton Institute. Contains OS data © Crown copyright and database right.

Report Version v53.0

Envirocheck®

LANDMARK INFORMATION GROUP*

Summary

Data Type	Page Number	On Site	0 to 250m	251 to 500m	501 to 1000m (*up to 2000m)
Agency & Hydrological					
BGS Groundwater Flooding Susceptibility	pg 1	Yes	Yes	Yes	n/a
Contaminated Land Register Entries and Notices					
Discharge Consents	pg 3			8	9
Prosecutions Relating to Controlled Waters			n/a	n/a	n/a
Enforcement and Prohibition Notices					
Integrated Pollution Controls					
Integrated Pollution Prevention And Control	pg 7				5
Local Authority Integrated Pollution Prevention And Control					
Local Authority Pollution Prevention and Controls	pg 8		1	2	7
Local Authority Pollution Prevention and Control Enforcements					
Nearest Surface Water Feature	pg 10		Yes		
Pollution Incidents to Controlled Waters	pg 10		2	3	10
Prosecutions Relating to Authorised Processes	pg 12				1
Registered Radioactive Substances					
River Quality					
River Quality Biology Sampling Points					
River Quality Chemistry Sampling Points					
Substantiated Pollution Incident Register	pg 13				3
Water Abstractions	pg 13			1	8 (*7)
Water Industry Act Referrals					
Groundwater Vulnerability Map	pg 17	Yes	n/a	n/a	n/a
Groundwater Vulnerability - Soluble Rock Risk	pg 18	1	n/a	n/a	n/a
Groundwater Vulnerability - Local Information			n/a	n/a	n/a
Bedrock Aquifer Designations	pg 18	Yes	n/a	n/a	n/a
Superficial Aquifer Designations	pg 18	Yes	n/a	n/a	n/a
Source Protection Zones	pg 18	1			
Extreme Flooding from Rivers or Sea without Defences				n/a	n/a
Flooding from Rivers or Sea without Defences				n/a	n/a
Areas Benefiting from Flood Defences				n/a	n/a
Flood Water Storage Areas				n/a	n/a
Flood Defences				n/a	n/a
OS Water Network Lines	pg 19		3	9	83

Envirocheck®

Summary

LANDMARK INFORMATION GROUP*

Data Type	Page Number	On Site	0 to 250m	251 to 500m	501 to 1000m (*up to 2000m)
Waste					
BGS Recorded Landfill Sites					
Historical Landfill Sites	pg 30	1	2	1	2
Integrated Pollution Control Registered Waste Sites					
Licensed Waste Management Facilities (Landfill Boundaries)	pg 31		1		
Licensed Waste Management Facilities (Locations)	pg 31		1	1	3
Local Authority Landfill Coverage	pg 32	2	n/a	n/a	n/a
Local Authority Recorded Landfill Sites					
Potentially Infilled Land (Non-Water)	pg 32		5	2	6
Potentially Infilled Land (Water)	pg 33	1	2	2	3
Registered Landfill Sites	pg 34	1	5		1
Registered Waste Transfer Sites	pg 36		1	1	5
Registered Waste Treatment or Disposal Sites					
Hazardous Substances					
Control of Major Accident Hazards Sites (COMAH)					
Explosive Sites					
Notification of Installations Handling Hazardous Substances (NIHHS)					
Planning Hazardous Substance Consents	pg 39				1
Planning Hazardous Substance Enforcements					

Envirocheck

LANDMARK INFORMATION GROUP*

Summary

Data Type	Page Number	On Site	0 to 250m	251 to 500m	501 to 1000m (*up to 2000m)
Geological					
BGS 1:625,000 Solid Geology	pg 40	Yes	n/a	n/a	n/a
BGS Estimated Soil Chemistry	pg 40	Yes	Yes	Yes	Yes
BGS Recorded Mineral Sites	pg 42	3	6	1	5
BGS Urban Soil Chemistry	pg 44	Yes	Yes	Yes	Yes
BGS Urban Soil Chemistry Averages	pg 47	Yes			
CBSCB Compensation District			n/a	n/a	n/a
Coal Mining Affected Areas	pg 47	Yes	n/a	n/a	n/a
Mining Instability	pg 47	Yes	n/a	n/a	n/a
Man-Made Mining Cavities					
Natural Cavities					
Non Coal Mining Areas of Great Britain				n/a	n/a
Potential for Collapsible Ground Stability Hazards	pg 47	Yes		n/a	n/a
Potential for Compressible Ground Stability Hazards	pg 47	Yes	Yes	n/a	n/a
Potential for Ground Dissolution Stability Hazards				n/a	n/a
Potential for Landslide Ground Stability Hazards	pg 47	Yes	Yes	n/a	n/a
Potential for Running Sand Ground Stability Hazards	pg 47	Yes	Yes	n/a	n/a
Potential for Shrinking or Swelling Clay Ground Stability Hazards	pg 48	Yes	Yes	n/a	n/a
Radon Potential - Radon Affected Areas			n/a	n/a	n/a
Radon Potential - Radon Protection Measures			n/a	n/a	n/a
Industrial Land Use					
Contemporary Trade Directory Entries	pg 49		25	55	107
Fuel Station Entries	pg 66			1	
Points of Interest - Commercial Services	pg 66		2	18	19
Points of Interest - Education and Health					
Points of Interest - Manufacturing and Production	pg 70		7	14	13
Points of Interest - Public Infrastructure	pg 73				3
Points of Interest - Recreational and Environmental	pg 73		2		
Gas Pipelines					
Underground Electrical Cables					